


# 32<sup>nd</sup> INTERNATIONAL GEOLOGICAL CONGRESS

QUATERNARY EUSTATIC
FLUCTUATIONS AND
BIOCHRONOLOGY OF
VERTEBRATE-BEARING
DEPOSITS CORRELATED WITH
MARINE TERRACES IN SICILY



Leader: L. Bonfiglio

Associate Leaders: V. Agnesi, F. Masini, C. Di Maggio

Field Trip Guide Book - B07

Florence - Italy August 20-28, 2004

**Pre-Congress** 

**B07** 

The scientific content of this guide is under the total responsibility of the Authors

#### Published by:

APAT – Italian Agency for the Environmental Protection and Technical Services - Via Vitaliano Brancati, 48 - 00144 Roma - Italy



#### Series Editors:

Luca Guerrieri, Irene Rischia and Leonello Serva (APAT, Roma)

#### English Desk-copy Editors:

Paul Mazza (Università di Firenze), Jessica Ann Thonn (Università di Firenze), Nathalie Marléne Adams (Università di Firenze), Miriam Friedman (Università di Firenze), Kate Eadie (Freelance indipendent professional)

#### Field Trip Committee:

Leonello Serva (APAT, Roma), Alessandro Michetti (Università dell'Insubria, Como), Giulio Pavia (Università di Torino), Raffaele Pignone (Servizio Geologico Regione Emilia-Romagna, Bologna) and Riccardo Polino (CNR, Torino)

#### Acknowledgments:

The  $32^{nd}$  IGC Organizing Committee is grateful to Roberto Pompili and Elisa Brustia (APAT, Roma) for their collaboration in editing.

#### Graphic project:

Full snc - Firenze

#### Layout and press:

Lito Terrazzi srl - Firenze



# 32<sup>nd</sup> INTERNATIONAL GEOLOGICAL CONGRESS

# QUATERNARY EUSTATIC FLUCTUATIONS AND BIOCHRONOLOGY OF VERTEBRATE-BEARING DEPOSITS CORRELATED WITH MARINE TERRACES IN SICILY

#### **AUTHORS:**

V. Agnesi<sup>1</sup>, L. Bonfiglio<sup>2</sup>, C. Ciurcina<sup>3</sup>, C. Conoscenti<sup>1</sup>, C. Di Maggio<sup>1</sup>, C. Di Patti<sup>1</sup>, G. Mangano<sup>2</sup>, F. Masini<sup>1</sup>, M. Pavia<sup>4</sup>, D. Petruso<sup>1</sup>, U. Spigo<sup>5</sup>

<sup>1</sup>Università di Palermo - Italy <sup>2</sup>Università di Messina - Italy <sup>3</sup>Museo "Paolo Orsi", Siracusa - Italy <sup>4</sup>Università di Torino - Italy <sup>5</sup>Sopraintendenza Archeologica, Catania - Italy

> Florence - Italy August 20-28, 2004

Pre-Congress B07

# Front Cover: In the square, the Pizzo Castellaro carbonatic massif cut by marine terraces at Acquedolci. The painting shows a reconstruction of the landscape about 200.000 years ago.



#### QUATERNARY EUSTATIC FLUCTUATIONS AND BIOCHRONOLOGY OF VERTEBRATE-BEARING DEPOSITS CORRELATED WITH MARINE TERRACES IN SICILY

Leader: L. Bonfiglio Associate Leaders: V. Agnesi, F. Masini, C. Di Maggio

### Itinerary for Excursion B07

The B07 Tour will meet at Catania Airport at 10: 00 am on Monday 16th August. The meeting point is in the "Arrivals" hall (look out for people holding up "B07 Excursion" signs; they will direct you to a bus). We will leave for Siracuse, visiting the "Paolo Orsi" Archaeological Museum. Lunch at Siracuse before going on to Spinagallo Cave. Overnight stay at Taormina.

#### DAY 2

Full day excursion to Taormina and Acquedolci - S. Teodoro cave. Overnight stay at Palermo.

#### DAY 3

Full day excursion to Monte Pellegrino and Alcamo. Overnight stay at San Vito Lo Capo.

#### DAY 4

Full day excursion to the neighbourhood of San Vito Lo Capo. In the afternoon transfer by bus to Palermo Airport

Sicily is the largest island in the Mediterranean, very well known all over the world for its beautiful landscapes, its very complex geological framework and its huge palaeontological heritage, preserved in the numerous cave deposits.

Five Pleistocene vertebrate complexes have recently been recognized on the island, differing as to composition and degree of endemism. Each complex corresponds to different dispersal events, of various provenance (African and/or European), and has been controlled by filtering barriers of varying intensities.

Variation in palaeogeography caused by tectonics and glacial and eustatic marine cycles have controlled the processes and timing of Middle Pleistocene and Late Pleistocene vertebrate faunal dispersion in Sicily, through temporary connections via the Straits of Messina and the Catanzaro isthmus (Southern Calabria). The field trip will illustrate the palaeontological and geomorphological evidence of variations in the palaeogeography of Sicily during the Pleistocene. At Acquedolci (North Eastern Sicily), where the very large S. Teodoro cave is also located, thousands of remains of the endemic hippo Hippopotamus pentlandi, associated with a few remains of other taxa, are displayed in the excavation trenches within a lacustrine deposit. Late Pleistocene deposits will also be seen in the excavation trenchs in the S. Teodoro cave.

Quaternary terraces in North Eastern and Western Sicily constitute very spectacular landscapes.

#### Introduction

Geological framework of Sicily and the Pleistocene land vertebrate-bearing deposits

#### L. Bonfiglio

The remains of Pleistocene land vertebrates in Sicily, although traditionally associated with caves, in fact occur in a variety of different environments, which reflect the diverse palaeogeographic conditions of the early, middle and late Pleistocene. The uneven distribution of fossil sites in different parts of the island is also determined by the associated diversity of lithologies.

Sicily consists essentially of three structural units, which have come to occupy their current position as a result of the convergent tectonics accompanying the collision between the European and African plates in the period from the early Miocene to the early Pliocene (Catalano and D'Argenio 1982). Of the three structural units, the Hyblean carbonate plateau, which acted as a foreland region, occupies the southeast of the island; the central and the central western regions consist mainly of terrigenous sediments, while to the North there is a succession of tectonic units with varying palaeogeographic settings and rock associations, although carbonate deposits are prevalent in the western area (Mountains of Palermo) while metamorphic rocks and terrigenous sediments predominate in the eastern zone (Nebrodi and Peloritani mountains).

The establishment of an extensional tectonic regime affecting Sicily from the early Pliocene onward resulted in the collapse of peripheral zones of the island and led to the creation of a series of deep marine basins occupying large areas around and between the two emerged blocks (North and South eastern areas, respectively) (Figure 1.1). (Bonfiglio and Piperno 1996). A continental limnic succession at Comiso made up of paleosols, lacustrine and aeolian deposits, constitutes the evidence of the first connection of the Hyblean Plateau with the northern sector of Sicily in the early Middle Pleistocene. From the beginning of the Middle Pleistocene onward, the evolution of Sicily was characterised by an uplifting tendency which led, in the late middle Pleistocene, to the emersion of the previous deep marine basins and to the establishment of a palaeogeography very similar to the present one. The island almost reached its present extension, being also bordered by a crown of coastal plains (Bonfiglio et al. 2002). In the late Pleistocene Volume n° 1 - from PR01 to B15

Figure 1.1 - Geographic outline of Sicily in the Lower Pleistocene (thick line) and extension of the known Eutyrrhenian shorelines (broken line). (From Bonfiglio and Piperno 1996, modified)

the interaction of neotectonic with eustatic marine cycles generated a series of marine terraces covered by littoral deposits or coastal plains, while creating a series of caves following ancient cliff-lines in areas with a limestone basement. The extent of uplift varied in the different areas, as indicated by the maximum elevations of Eutyrrhenian terrace deposits with *Strombus bubonius*, found at about 30 metres above the present sea level in the Hyblean Plateau and in the

Palermo hills, and at 104 metres in the Peloritani (Di Grande and Raimondo 1984; Bonfiglio and Violanti 1984). From the late Middle Pleistocene onward, the establishment of an intermittent filter barrier in the area of the Messina Straits probably controlled the processes and timing of the Late Middle Pleistocene-Late Glacial vertebrate faunal dispersion in Sicily.

#### Pleistocene land vertebrates of Sicily

L. Bonfiglio, G. Mangano, F. Masini, M. Pavia, D. Petruso

The rich palaeontological heritage of Pleistocene land vertebrates in Sicily indicates that different faunal complexes inhabited the island over time. Until 1985, most of the known Pleistocene vertebrate remains of Sicily came from cave deposits and little was known about the palaeoenvironmental conditions of the vertebrate-bearing deposits. Most of the older studies on Quaternary vertebrates in Sicily have focused on evolutionary and taxonomic aspects (Vaufrey 1929; Accordi and Colacicchi 1962; Ambrosetti 1968; Brugal 1987) with the aim of identifying the continental species from which the Sicilian ones derived.

Chronological arrangements of the various Pleistocene mammal assemblages of Sicily were

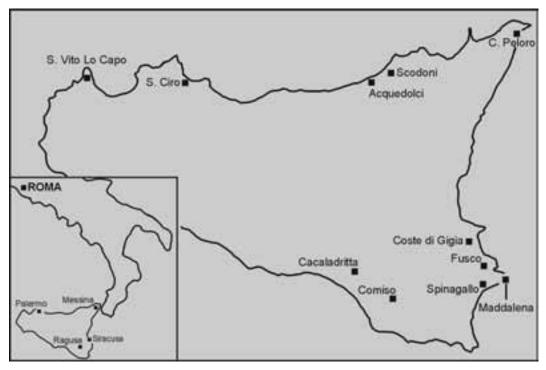


Figure 2.1 - Location of the Pleistocene vertebrate-bearing deposits correlated with marine deposits in Sicily. (From Bonfiglio et al. 2003)



#### QUATERNARY EUSTATIC FLUCTUATIONS AND BIOCHRONOLOGY OF VERTEBRATE-BEARING DEPOSITS CORRELATED WITH MARINE TERRACES IN SICILY

Elephas falconeri F.C.	Elephas mnaidriensis F.C.	Grotta S. Teodoro - Pianetti F.C.	Castello F.C.
Vulpes sp.	Panthera leo	Crocuta crocuta cf. spelaea	Canis lupus
Lutra trinacriae	Crocuta crocuta cf. spelaea	Canis cf. lupus	Vulpes vulpes
	Canis lupus	Vulpes vulpes	
Elephas falconeri	Lutra trinacriae	Ursus cf. arctos	Equus caballus
	Ursus cf. arctos		Equus hydruntinus
Crocidura esuae		Elephas mnaidriensis	Sus scrofa
Leithia cartei	Elephas mnaidriensis	Sus scrofa	Cervus elaphus
Leithia melitensis	Sus scrofa	Equus hydruntinus	Bos primigenius
Maltamys gollcheri	Hippopotamus pentlandi	Cervus elaphus siciliae	
Bats, several species	Cervus elaphus siciliae	Bos primigenius siciliae	Erinaceus europaeus
	Dama carburangelensis		Crocidura cf. sicula
Birds	Bos primigenius siciliae	Erinaceus cf. europaeus	Microtus (Terricola) ex gr. savii
	Bison priscus siciliae	Crocidura cf. sicula	Apodemus sp.
Emys orbicularis		Apodemus cf. silvaticus	Lepus europaeus
Testudo hermanni	Erinaceus europaeus	Microtus (Terricola) ex gr. savii	
Geochelone sp.	Crocidura aff. esuae	Chiroptera	Birds
Lacerta siculomelitensis	Leithia cf. melitensis		
Lacerta viridis	Maltamys cf. wiendincitensis	Birds	
Lacerta sp.			
Coluber cf. viridiflavus	Birds	Podarcis sp.	
Natrix sp.		Gekkonidae	
-	Emys orbicularis	Testudo sp.	
Discoglossus cf. pictus	Testudo hermanni	Anura	
Bufo cf. viridis	Lacerta siculomelitensis		
Hyla sp.		Hyla gr. H. arborea	
	Discoglossus cf. pictus	Rana sp.	
		Bufo cf. viridis	
	Vulpes sp. Lutra trinacriae  Elephas falconeri  Crocidura esuae Leithia cartei Leithia melitensis Maltamys gollcheri Bats, several species  Birds  Emys orbicularis Testudo hermanni Geochelone sp. Lacerta siculomelitensis Lacerta viridis Lacerta viridis Lacerta sp. Coluber cf. viridiflavus Natrix sp.  Discoglossus cf. pictus Bufo cf. viridis	Vulpes sp. Lutra trinacriae Crocuta crocuta cf. spelaea Canis lupus Lutra trinacriae Ursus cf. arctos  Crocidura esuae Leithia cartei Bats, several species Birds Birds Birds Birds Bison priscus siciliae Dama carburangelensis Bison priscus siciliae Bison priscus siciliae Emys orbicularis Testudo hermanni Geochelone sp. Lacerta siculomelitensis Lacerta viridis Lacerta viridis Natrix sp. Emys orbicularis Testudo hermanni Crocidura aff. esuae Leithia cf. melitensis Maltamys cf. wiendincitensis Lacerta sp. Coluber cf. viridiflavus Discoglossus cf. pictus Bufo cf. viridis Hyla sp.	Vulpes sp.     Panthera leo     Crocuta crocuta cf. spelaea       Lutra trinacriae     Crocuta crocuta cf. spelaea     Canis cf. lupus       Elephas falconeri     Lutra trinacriae     Ursus cf. arctos       Crocidura esuae     Elephas mnaidriensis     Sus scrofa       Leithia cartei     Elephas mnaidriensis     Sus scrofa       Leithia melitensis     Sus scrofa     Equus hydruntinus       Maltamys gollcheri     Hippopotamus pentlandi     Cervus elaphus siciliae       Bats, several species     Cervus elaphus siciliae     Bos primigenius siciliae       Birds     Bos primigenius siciliae     Erinaceus cf. europaeus       Emys orbicularis     Apodemus cf. silvaticus       Testudo hermanni     Erinaceus europaeus     Microtus (Terricola) ex gr. savii       Geochelone sp.     Crocidura aff. esuae     Chiroptera       Lacerta siculomelitensis     Leithia cf. melitensis       Lacerta viridis     Maltamys cf. wiendincitensis       Lacerta sp.     Gekkonidae       Coluber cf. viridiflavus     Birds       Natrix sp.     Gekkonidae       Emys orbicularis     Testudo sp.       Discoglossus cf. pictus     Anura       Bufo cf. viridis     Lacerta siculomelitensis       Hyla gr. H. arborea       Discoglossus cf. pictus

Table 2.1 - Composition of Quaternary Faunal Complexes of Sicily. (From Bonfiglio et al. 2002, modified)

based on the assumption of the phyletic derivation of the dwarf elephant Elephas falconeri from the middle sized Elephas mnaidriensis, which was in turn considered a direct descendent of Elephas antiquus. Vaufrey (1929) was inclined to assume a post-Tyrrhenian age for all the vertebrate faunas. Following the studies of Accordi (1965) it was thought that most of the size reduction of elephants in Sicily took place during the period preceding the Tyrrhenian. The smallest species (Elephas falconeri) was considered to be limited to the early Würm period and to have evolved as a consequence of environmental stress linked to the Würmian climatic cooling (Ambrosetti 1968; Kotsakis 1979). Stratigraphic and taphonomic features have generally been disregarded, although the first valuable scientific paper dealing with the excavations of the Hippopotamus pentlandi-bearing deposits of the S. Ciro cave (Palermo), carried out by Abbot Scinà (1831), contains many interesting observations on the relationship between the vertebrate-bearing deposits and the underlying marine sands which extend inside and outside the cave.

Vaufrey (1929), Accordi and Colacicchi (1962) and Accordi (1965) also provide interesting remarks regarding the relationship between vertebrate-bearing deposits and marine deposits.

Since 1985, a new synthesis has incorporated further stratigraphic and aminostratigraphic data (Belluomini

and Bada 1985; Bada et al. 1991; Burgio and Cani 1988; Bonfiglio 1987; 1991; 1992 a; 1992 b; 1995; Bonfiglio and Burgio 1992; Bonfiglio and Insacco 1992; Chilardi and Gilotti in Basile and Chilardi 1996; Bonfiglio et al. 1993, 1996; 2000; 2002; Di Maggio et al. 1999). Taphonomic data show that Pleistocene vertebrates were distributed in both cave environments and broad, open environments and numerous relationships have been found between the vertebrate bearing deposits and terraced marine deposits, which can be correlated with the  $\delta^{18}$ O isotopic record and the main palaeogeographic events in Sicily (Figure 2.1).

The new data essentially concerns the following aspects:

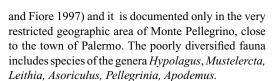
- a-Number and composition of the Pleistocene faunal complexes
- **b**-Stratigraphic, environmental and taphonomic data **c**-Chronological data
- **d**-Geographic distribution of vertebrate bearing deposits and palaeogeography.
- **a** Number and composition of Pleistocene Faunal Complexes (F.C.) (Tab. 2.1; 2. 2)

The Pleistocene vertebrate assemblages of Sicily can be arranged into 5 phases or Faunal Complexes (F.C.), occurring from the early Pleistocene to the Late Glacial (Bonfiglio et al. 2001; 2002).

Monte Pellegrino F. C.. This is the oldest Quaternary fossil record so far known (late Villafranchian, Burgio

Elephas falconeri F.C.	Elephas manidriensis F.C.	Grotta S. Teodoro - Pianetti F.C.	Castello F.C.	
Geronticus eremita	Tachybaptus ruficollis	Branta sp.	Calonectris diomedea	
Cygnus cfr. C. cygnus	Podiceps cristatus	Falco columbarius	Puffinus yelkouan	
Cygnus equitum (E)	Podiceps auritus	Falco tinnunculus	Podiceps cristatus	
Anser erythropus	Phalacrocorax carbo	Coturnix coturnix	Phalacrocorax aristotelis	
Branta cfr. B. ruficollis	Pelecanus crispus	Alectoris graeca	Anser erythropus?	
Anas crecca/querquedula	Ixobrychus minutus	Vanellus vanellus	Anser fabalis?	
Anas penelope	Botaurus stellaris	Pluvialis cf. P. apricaria	Branta leucopsis?	
Marmaronetta angustirostris	Egretta garzetta	Scolopax rusticola	Falco tinnunculus	
Accipiter gentilis	Ardea cinerea	Columba livia / oenas	Falco naumanni	
Accipter nisus	Plegadis falcinellus	Hirundinidae indet.	Alectoris graeca	
Falco tinnunculus	Cygnus falconeri (E)	Turdus sp.	Rallus aquaticus	
Falco subbuteo	Anser anser	Pyrrhocorax pyrrhocorax	Crex crex	
Falco eleonorae	Anser fabalis	Pyrrhocorax graculus	Tetrax tetrax	
Falco columbarius	Anser albifrons	Passeriformes indet	Columba livia	
Coturnix coturnix	Anas plathyrhyncjos	Tubberriornies maet	Columba palumbus	
Rallus acquaticus	Anas acuta		Cuculus canorus	
Fulica atra	Anas strepera		Athene noctua	
Grus grus	Anas querquedula		Asio otus	
Grus melitensis (E)	Anas crecca		Strix aluco	
Tetrax tetrax	Aythya fuligula		Apus apus/pallidus	
Recurvirostra avosetta	Mergus merganser		Picus viridis	
Scolopax rusticola	Oxyura leucocephala		Hirundo daurica/rustica	
Limosa limosa/lapponica	Pandion halietus		Garrulus glandarius	
Larus minutus	Gyps melitensis (†)		Pyrrhocorax pyrrhocorax	
Larus ridibundus	Aquila heliaca		Pyrrhocorax graculus	
Pterocles alchata	+ *		· · · · · · · · · · · · · · · · · · ·	
	Accipiter gentilis Accipiter nisus		Corvus monedula Corvus corone	
Columba livia/oenas	Falco tinnunculus			
Columba palumbus			Corvus corax	
Streptopelia turtur	Falco columbarius Coturnix coturnix		Sturnus unicolor/vulgaris	
Tyto n. sp. (E)			Sturnus roseus	
Otus scops	Fulica atra		Carduelis chloris	
Athene trinacriae	Grus grus		Emberiza sp.	
Asio otus	Otis tetrax		Passeriformes indet	
cfr. Surnia ulula	Otis tarda			
Caprimulgus cfr. C. europaeus	Scolopax rusticola			
Apus apus/pallidus	Numenius phaeopus			
Tacymarptis melba	Pterocles orientalis			
Dendrocopos leucotos	Columba palumbus			
Picus viridis	Columba oenas			
Calandrella brachydactyla	Bubo bubo			
Lullula arborea	Strix aluco			
Hirundo daurica/rustica	Athene noctua			
Anthus sp.	Asio otus			
Prunella modularis	Tacymarptis melba			
Erithacus rubecula Oenanthe cfr. O. hispanica	Coracias garrulus			
1	Picus viridis			
Monticola solitarius	Hirundo daurica/rustica			
Turdus sp.	Anthus sp.			
Sylvia sp.	Erithacus rubecula Turdus viscivorus			
Phylloscopus sibilatrix/collybita  Lanius senator	Turdus viscivorus Turdus merula			
Pica pica	Sylvia sp.			
Pyrrhocorax graculus	Pica pica			
Pyrrhocorax pyrrocorax	Pyrrhocorax pyrrhocorax			
Corvus monedula	Corvus corone			
Corvides as an (E)	Sturnus unicolor/vulgaris			
Corvidae n. sp. (E)	Fringilla coelebs			
Sturnus vulgaris/unicolor				
Petronia petronia				
Fringilla coelebs/montifringilla				
Serinus sp.				
Carduelis chloris				
Carduelis sp.			+	
Pyrrhula pyrrhula				
Coccothraustes coccothraustes				
Emberiza sp.				

Table 2.2 - Composition of Quaternary avifauna of Sicily: (E) indicates the endemic species of the Siculo-Maltese archipelago; (†) indicates extinct species. (From Bonfiglio et al. 2002)



The composition of the Monte Pellegrino fauna - unique for the Mediterranean islands - suggests it may have been derived in part from an older, not locally known, population phase (Messinian age? Azzaroli and Guazzone 1979) and partially from younger dispersals from Europe. The different degree of endemism and the different geographical affinity of the taxa, indicate a polyphasic origin (Masini et al. 2002).

*Elephas falconeri* F. C. This Faunal Complex is even poorer than the preceding one in mammalian biodiversity. The poorly diversified fauna includes, besides the pigmy elephant, members of the genera *Crocidura*, *Lutra*, *Leithia*, *Maltamys*, a giant tortoise, and a rich typical endemic avifauna (Pavia 1999; Pavia & Mourer-Chauviré 2002).

The shrew Crocidura esuae is an endemic species, of uncertain bio-geographic affinity (Kotsakis 1986). Large mammals include the pigmy elephant Elephas falconeri, greatly reduced in size, and a member of the Lutrinae (genus Lutra). Neither the ancestor nor the geographic provenance of E. falconeri has been determined unequivocally. Even though its derivation from a Paleoloxodontine elephant is accepted by several authors, its possible origin from European Elephas antiquus stock, or from a north African species, is still a matter for discussion. Moreover, also the composition of this faunal complex reveals a polyphasic origin; some taxa are relics from the preceding phase and others are 'newcomers' that probably entered the island through a strongly filtering barrier (Masini et al. 2002).

Elephas mnaidriensis F. C: The large mammal assemblage of this Faunal Complex is completely renewed with respect to the preceding F. C. The pigmy E. falconeri is extinct, while the faunal composition is more balanced and includes top predators such as the lion and the spotted 'cave' hyena. The faunal composition is quite similar to that found in the southern Italian peninsula, and the continental forerunner of most of these taxa has been fairly accurately identified. The only significant absence is that of perissodactyls (rhinos and horses). The herbivorous taxa (bison, aurochs, fallow deer, red deer, hippo) are moderately modified with respect to the cogeneric or cospecific taxa from the Italian mainland and the endemic nature of the fauna is

apparent mainly from the modest reduction in size. *E. mnaidriensis* is a smaller, but not extremely modified, descendant of *Elephas antiquus*. The red deer *Cervus elaphus siciliae* is slightly reduced in size (about 20%). *Dama carburangelensis* (previously identified as *Megaceroides carburangelensis*) is probably derived from fallow deer populations (*Dama dama tiberina*) widespread in central and southern Italy during the late Middle Pleistocene (Abbazzi et al. 2001).

A peculiarity of this fauna is the very low diversity of small mammals, which are represented only by survivors from the *E. falconeri* F. C. (*Leithia*, *Maltamys* and *Crocidura esuae*; Petruso D. 2002, unpublished PhD dissertation). Knowledge of the composition of the avifauna is still incomplete (Pavia M. 2001, unpublished PhD dissertation). One endemic species of birds, *Cygnus falconeri* occurs. Typical continental taxa (i. e. Galliforms) are still lacking. On the whole the avifauna assemblages are partially renewed like the mammal fauna.

The San Teodoro Cave - Pianetti - F. C. dates back to the last glacial cycle. The faunal history of this period is characterized by extinction events (hippopotamus, endemic dormice and *Crocidura esuae*), and by the dispersal of equids (*Equus hydruntinus*) and of mainland small mammals, which are represented by taxa still occurring in Sicily (*Microtus (Terricola*) ex gr. savii, Crocidura cf. sicula, Apodemus cf. sylvaticus, Erinaceus europaeus) (Bonfiglio et al. 1997; 2001). Almost all the large mammals belonging to this F. C. seem to be descended from *Elephas mnaidriensis* F. C. Endemic species of avifauna are lacking, while the strictly continental Alectoris graeca occurs.

<u>Castello F. C.</u> Finally, the Late Glacial associations show a dramatic decrease in diversity, missing all endemic large mammals still occurring in the S. Teodoro Cave - Pianetti F. C. Late glacial fauna, which are similar to continental ones, are associated to lithic industries and cultural evidences of Epigravettian culture (Upper Palaeolithic) and, following some authors (Kotsakis 1979), include taxa present in one (*Equus hydruntinus*) or both (*Sus scrofa*) previous faunal complexes.

# **b** - Stratigraphic, environmental and taphonomic data

The assemblages of the Monte Pellegrino F.C. and those of the S. Teodoro Cave - Pianetti and Castello F.C. are contained in caves and fissure-filling deposits which have no direct relationship with marine deposits.



The assemblages of the *Elephas falconeri* and of the *Elephas mnaidriensis* F.C. are contained in cave and in fissure-filling deposits as well as in coastal plain and/or in ancient shorelines, beach deposits and marine terraces, frequently associated with a lagoon or swamp. Limnic deposits related to small freshwater basins also occur, often in relation to coastal and fully marine deposits (Figure 2.1).

The biodiversity, the preservation conditions and the concentration of the skeletal remains vary greatly according to the different environments.

Littoral marine sands - In the late Middle Pleistocene sandy gravel outside the S. Ciro cave, the rare hippopotamus and elephant remains (molars, limbs) are disarticulated, encrusted by serpulid polychaetes worms and associated with a rich marine fauna of littoral euryhaline environment (Galletti and Scaletta 1991). An isolated scapula of Elephas mnaidriensis comes from Thyrrhenian marine deposits at the Maddalena peninsula (Siracusa) (Accordi 1965; Di Grande and Raimondo 1984).

Deltaic marine clay sands - At Contrada Cacaladritta (south eastern Sicily) rare skeletal remains of hippopotamus, elephant, aurochs are concentrated in deltaic Middle Pleistocene clay sands with Ostrea edulis (Bonfiglio and al. 1996).

Deltaic marine gravels and sands - Disarticulated, fragmented, worn and mechanically selected remains of elephant, hippopotamus, red deer, bear, tortoise are contained in the deltaic marine gravel and sandy deposits underlying Thyrrhenian sands with *Strombus bubonius* at Cape Peloro. Serpulids

encrust some skeletal elements (Bonfiglio and Berdar 1979; Bonfiglio and Violanti 1984).

Fluvial and lacustrine coastal plain deposits - The continental limnic succession at Comiso contains the first occurrence of the *Elephas falconeri* F. C. (Bonfiglio and Insacco 1992).

The gravel, sandy and silty deposits of the coastal plain environment of Contrada Fusco, near Syracuse, contain almost all the vertebrate taxa of the *Elephas mnaidriensis* Faunal Complex The coastal plain deposits overlie Early Pleistocene bathyal clays and underlie Tyrrhenian calcarenites (Cassoli and Tagliacozzo, Chilardi, Chilardi and Gilotti, Kotsakis, in Basile and Chilardi 1996; Pavia M. 2001, unpublished PhD dissertation).

The silty, laminated lacustrine deposits at Acquedolci (Day 2, Stop 2.2) belong to the coastal plain environment.

Cave deposits correlated with marine deposits – The vertebrate assemblage containing abundant remains

of Hippopotamus pentlandi associated with rare remains of Elephas mnaidriensis, Cervus siciliae, Dama carburangelensis, Bos primigenius siciliae, Canis lupus, Ursus cfr. arctos, Crocuta spelaea of the S. Ciro cave, overlie middle Pleistocene marine sands (Scinà 1831; Fabiani 1928).

At Spinagallo cave (Day 1, Stop. 1.2) the lower vertebrate deposits overlie Middle Pleistocene littoral calcarenites (Accordi and Colacicchi 1962; Di Grande and Raimondo 1984; Bonfiglio 1992 a)

Vertebrate-bearing deposits overlying terraces - At the San Vito Lo Capo peninsula (Day 4) mammal remains of the Elephas falconeri F.C. and of the Elephas mnaidriensis F.C. overlie marine terraces correlated with the IOS 11-15 and with the IOS 5a or 5e respectively (Di Maggio et al. 1999). In eastern Sicily, vertebrate bearing deposits overlie the large Tyrrhenian abrasion platforms extending from Taormina to Cape Peloro to Acquedolci, between 80 and 105 m a.s.l. (Bonfiglio 1987; Bonfiglio 1992 b). Karst fissure - In this environment the bones were accumulated in different ways. Taphonomic characters in the different sites suggest that detritus and bones scattered on the surface filled the cavity by the action of gravity and/or washing, or that surface opening of the fissure may have acted as a trap for living animals.

#### ${f c}$ - Chronological data

Where correlated with marine sediments, the assemblages of the *Elephas falconeri* F. C. are associated with deposits belonging to the early middle Pleistocene. The limnical deposits at Comiso may correspond to the beginning of the "Roman regression" (Ruggieri and al. 1976) that roughly correlates with stage 22 of  $\delta^{18}$ O isotopic record, while the *E. falconeri* bearing deposits at Spinagallo cave may correspond to younger oscillations of the oxygen isotope curve.

Amino-acid racemization dating yielded an age of 455  $\pm$  90 Ky for *Elephas falconeri* from the Spinagallo and Luparello cave deposits (Bada and al. 1991). The most likely time interval for this Faunal Complex seems to be from stage 22 to a still not precisely defined oscillation of the oxygen isotope curve, not younger than IOS6.

Where correlated with the sediment of littoral environments, the assemblages of the *E. mnaidriensis* F. C. are associated with deposits dated late Middle Pleistocene and/or Upper Pleistocene (Bonfiglio and Burgio 1992; Bonfiglio et al. 1996). Bada et al. (1991) assigned an age of  $200 \pm 40 \,\mathrm{Ky}$  to this faunal complex.



ESR dating for teeth enamel of *Elephas mnaidriensis* and *Hippopotamus pentlandi* from Contrada Fusco provided an age ranging between  $146.8 \pm 28.7$  and  $88.2 \pm 19.5$  Ky (Rhodes 1996).

# **d** - Geographic distribution of vertebrate bearing deposits and palaeogeography.

Fossil documentation of Quaternary mammalian populations in Sicily is not evenly distributed in time and space. A trend is evident towards a richer fossil record from the Early Pleistocene to the Late Glacial, the latter fossils being most widespread. The geographic distribution could be related to taphonomical factors and to effective differences in paleogeography in the insular system (Bonfiglio and Burgio 1992), while the reason why the number of sites and stratigraphic levels varies so greatly with respect to time (younger sites are much more numerous) has never been investigated. This pattern, widespread in regions in which tectonic activity is very intense, is probably due to the destruction of older deposits by intense erosion (Masini et al. 2002).

The two oldest F. C.. (Monte Pellegrino and E. falconeri F.C.) characterized by strongly endemic faunal assemblages, denote the occurrence of an insular system made up of small geographically isolated islands, with very difficult and sporadic connections with the mainland. Palaeogeographic data does not provide information on the route followed by dispersals for the Monte Pellegrino F.C. According to Bonfiglio and Piperno (1996) the distribution of the E. falconeri assemblages in southeastern and western Sicily and the scattered traces of Lower Palaeolithic artefacts in the Hyblean Plateau and along the area linking it to western Sicily, suggest that the dispersal events of humans and of some faunal elements might have followed the same route. According to the latter authors the hypothesis of an African provenance for both E. falconeri and human populations through the Sicilian-Tunisian isthmus during the Early Pleistocene should at least merit a fresh and more detailed re-consideration (see Alimen 1975; Kelling and Stanley 1972; Vaufrey 1929).

The vertebrate-bearing deposits of the late-middle and early-late Pleistocene assemblages (*Elephas mnaidriensis* F. C.) are very numerous, contained in the upraised remnants of coastal plains as well as in caves and fissures and have a wide distribution all over the island.

During the late Pleistocene a strong uplift, accompanied by the contemporaneous sea water low-standing led to the disappearance of the humid

#### Field itinerary

#### DAY 1

#### **Stop 1.1:**

The "Paolo Orsi" Museum

C. Ciurcina

The Museum is located near the Neapolis archaeological area, within the grounds of a famous estate, the Villa Landolina. The estate also contains important ancient remains, such as parts of the archaic Geek necropolis, stretches of the Hellenistic road system, pagan hypogea and Christian catacombs. The estate was acquired in the 1960's expressly for the construction of the new Archaeological Museum. More space was needed to display all the finds from excavations carried out by the Superintendence for Antiquities of Syracuse which, until 1987, was also responsible for all of eastern Sicily from the times of the great archaeologist Paolo Orsi, after whom the Museum is named. The unusual structure of the museum consists of an articulated system of three parts on three levels; these in turn are organized around a central hall. The exhibition layout was conceived as a continuous and flexible space rather than traditionally distinct rooms. The central hall houses an auditorium for didactic audiovisual presentations keyed to the museum visit. Laboratory and storage space (ca. 3.000 sq. meters) are found on the lowest floor.

The museum, which covers a total of 9,000 square meters, was planned by Giuseppe Voza according to the most modern criteria for museum design. The second level covers the periods from Prehistoric to Classical, with the presentation of the stratigraphic sequence of Syracuse through the medieval and, environments of the coastal plains. As a matter of fact the deposits of the youngest F. C. ("S. Teodoro cave-Pianetti", "Castello") are numerous, but they are limited to the caves. The faunal composition of these complexes is consistent with the disappearance of the humid environments (coastal plains with lagoons or swamps) replaced by dry conditions.

The three dispersals documented in Sicily from the late Middle Pleistocene to the Late Pleistocene prove the possibility of a connection existing between the island and the continent through the Straits of Messina area.

The studies still in progress could enhance our knowledge on how and to what extent "discontinuous" insularity conditions interact with

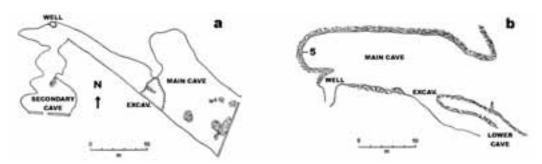


Figure 4.1 - Plan (a) and longitudinal section (b) of the Spinagallo caves and location of excavations; 5: bone breccia encrusting the walls of the main cave. (From Accordi et al. 1959)

climatic and environmental changes in determining the faunal changes of Sicily during the last phases of the Pleistocene.

modern period. The over 18,000 objects are presented in terms of their documentary value rather than in a predetermined hierarchy of artefact importance.

Section A contains the documentation for the Sicilian prehistoric and proto-historic periods. This section is preceded by a sector illustrating the geomorphological pattern of the Mediterranean and the paleogeography of the Hyblean region. Fossil

samples and stone tools linked to the stratigraphic sequence presented in the didactic panels are also included in the display. The Quaternary fauna of Sicily and the phenomena of dwarfism and gigantism found in the island environment, are demonstrated in the Pleistocene faunal remains in the plaster casts of two dwarf elephants. These, with the Upper Palaeolithic and Mesolithic stone tools, document the most important deposits found in Eastern Sicily (Spinagallo, S. Teodoro, Corruggi, Giovanna caves, Fontana Nuova, Canicattini Bagni, etc.).

Secion B is dedicated to the Greek colonies and to

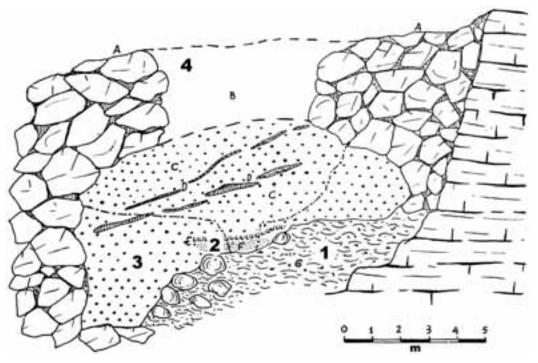
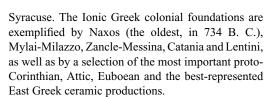


Figure 4.2 - Longitudinal section through the Spinagallo lower cave; A, floor of the main cave; B, roof of collapsed and cemented blocks. For numbers see the text. (From Accordi and Colacicchi 1962, modified)



Section C offers evidence of the subcolonies of Syracuse, the Hellenized centres, the colonies of Gela and Agrigento.

At the beginning of the prehistoric section the location of the various cultures is indicated by differently coloured points of light in a diorama of a satellite photograph of Eastern Sicily.

#### **Stop 1.2:**

#### The Spinagallo caves

#### L. Bonfiglio, G. Mangano

The stratigraphy of the three Spinagallo caves, on the south-western border of the Hyblean Plateau, has been described by Accordi and Colacicchi (1962). Almost all the taxa of the *Elephas falconeri* F. C. studied come from this cave (Kotsakis 1977, 1986; Kotsakis

and Petronio 1981; Petronio 1970; Pavia 1999) from which hundreds of bones of the pygmy elephant have also been collected.

The caves occur in the upper part of a high cliff, inside Miocene limestone, with bases at the height of 130 m (upper cave), 120 m (main cave) and 116 m (lower cavity), respectively (Figure 4.1); the two highest ones open onto the surface of the cliff. Only the main cave and the lower hypogean cavity have been investigated. The stratigraphic diagram proposed by the Authors is heavily conditioned by the old ideas, proposed by Vauffrey (1929), on the chronological succession of pygmy elephants in Sicily. According to the Authors, the main stratigraphic elements at Spinagallo, starting from the bottom of the lower cavity, are (Figure 4.2):

- 1- Middle Pleistocene calcarenite ("panchina"), which occupies the bottom of the cavity; a wavecut notch and Lithodomes holes occur on the inside wall, consisting of Miocene limestone.
- 2 Dark red clays with remains of Chiroptera.
- 3 Unstratified sands and reddish soil containing:

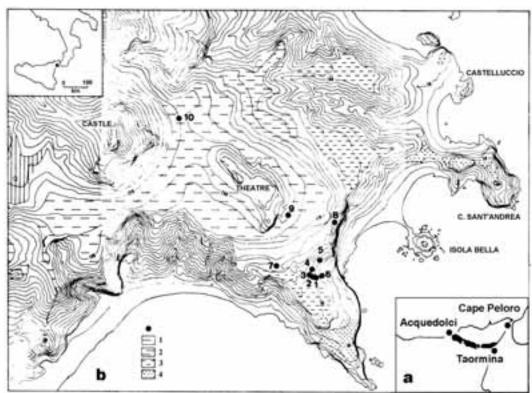


Figure 5.1 - Extension of the carbonatic Longi Taormina nappe (black in a) and topograpphy of the Taormina area (b): numbered black circle: caves; 1-4: terraces extending between 220-180 m a.s.l. (1), 140-160 (2); 130-60 (3), 25-30 (4), respectively. (From Bonfiglio 1982, modified).

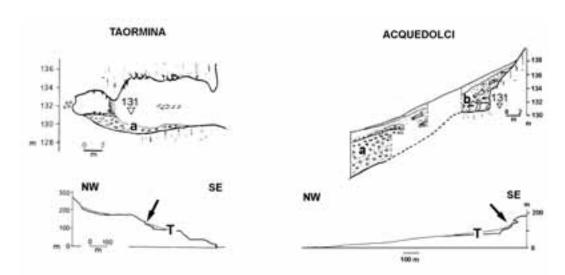


Figure 5.2 - Extension of the Tyrrhenian abrasion platform (T) and structure of the inner margin of the terrace located between 130 and 60 m a.s.l. at Taormina and Acquedolci; a, littoral gravels; b, palaeosoil and lacustrine deposits at Acquedolci. (From Bonfiglio 1991, modified).

*Elephas melitensis*, *E. falconeri*, a dwarf fox, *Leithia melitensis*, *L. cartei*, Insectivora, Chiroptera, Amphibia, Reptilia, Aves.

4 - A breccia cemented by stalagmite sets up the ceiling of the hypogean cavity and the floor of the main cave.

5 – Bone breccia containing remains of *Hippopotamus* pentlandi and of deer, crusts on the walls of the main cavity (Figure 4.1 b).

Ambrosetti (1968), who tried to give a more straight-forward reconstruction of the events, was unable to overcome the need to consider the bone breccia (5) older than the deposits with remains of pygmy elephant, which he attributed to the species *E. falconeri*, showing that *E. melitensis* is the masculine morphotype of *E. falconeri*.

According to Bonfiglio (1992 a) the succession of events at Spinagallo caves are: excavation of the caves by karst phenomena, by far preceding the early middle Pleistocene transgression which modelled the cliff, exposed the hypogean caves, and deposited the "panchina", producing the notch and the lithodome holes in the inner wall of the lower cave. The following steps all belong to a continental environment that underwent variable morphoclimatic conditions. After subaerial alteration (dark-red clays), sands were accumulated, with remains of the vertebrates living on the Plateau, probably through fissures or swallows which have since disappeared or have not yet been located.

After the deposit of the sterile breccia (4), deposition

of the main cavity breccia (5) occurred. The removal of the highest filling levels, with the preservation of residual crusts on the walls, is a phenomenon common to most Sicilian caves. In the fossil bird assemblage found in the lower cavity, *Athene trinacriae* and *Tyto* n. sp. (Strigiforms) have endemic characteristics. *Tyto* has evolved towards gigantism, reaching dimensions slightly smaller than the modern *Bubo bubo*. It is considered the main accumulator of small and medium size vertebrate remains in the Spinagallo cave and in other karst cavities of the "*E. falconeri* F.C." (Pavia in press; Pavia and Mourer-Chauvireé 2002).

#### DAY 2

#### **Stop 2.1:**

#### Taormina Pleistocene terraces and caves L. Bonfiglio

A Mesozoic carbonatic massif crops in the Taormina area, belonging to the Longi Taormina nappe, the lowermost tectonic unit of the Peloritani chain. The Longi Taormina nappe extends from South East (Taormina) to North West (Acquedolci) (Figure 5.1, a) and underlies the metamorphic rocks which mainly constitute the substrate of the Peloritani chain. In North Eastern Sicily several Pleistocene marine terraces have been recognized; these originated from the interaction between Pleistocene uplift of the region and eustatic changes in the sea level. They range from 600 m a.s.l. (the oldest one) to 25-30 m (the youngest one) (Hugonie 1982). The widest

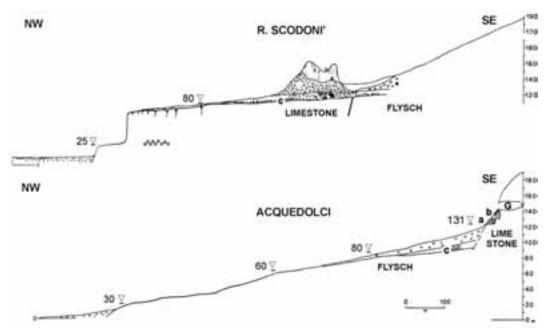


Figure 6.1 - Location of the lacustrine deposits (b) overlying the littoral deposits (a) at the inner margin of the terrace extending between 130 and 60 m a.s.l. at Acquedolci, and of the fossiliferous deposits (c) overlying the Tyhhrenian abrasion platform at Acquedolci and Scodonì; G: the S. Teodoro cave. (From Bonfiglio 1987, modified)

terrace is located between the altitudes of 130 and 60 m a.s.l. and includes an abrasion platform underlying Eutyrrhenian marine sediments with *Strombus bubonius* which have been recognised at Cape Peloro, North of Messina (Bonfiglio and Violanti 1984). It is only on the carbonatic substrate of Taormina and the Acquedolci area, on the inner edge of the terrace and underneath the continental deposits, that evidence (waterline ridge, lithodome holes, abrasion platform) still remains of a shoreline older than the Eutyrrhenian abrasion platform.

Evidence of Pleistocene evolution of the Taormina area was collected by several authors between 1884 and 1936 and has been summarized by Bonfiglio (1981). On the carbonatic substrate marine terraces and littoral deposits, Lithodomus holes, wavecut notches, caves and continental deposits have been recognized at different heights a.s.l. (Figure 5.1, b). Most of them have been destroyed by the expansion of the town. The best preserved terraces extend between 220-180, 140-160, 130-60 and 25-30 m a.s.l., respectively. Mammal remains (*Hippopotamus pentlandi, Elephas mnaidriensis, Cervus elaphus siciliae*) come from littoral fossiliferous gravels of the 220-180 and 140-160 terraces. The thin littoral covering of the 130-60 terrace is overlain by pyroclastites which most

probably come from the Etna volcano. Remains of elephant, hippo and deer also come from caves  $n^{\circ}$  3, 8, 10 (Figure 5.1, b). A littoral conglomerate and a wavecut notch, perforated by lithodomus holes and encrusted by Vermetids, may be seen inside cave  $n^{\circ}$  7, which also contains relics of an Upper Palaeolithic soil with feeding remains (mammal bones) and associated stone artefacts.

The beautiful Greek theatre will also be visited.

# **Stop 2.2:** Acquedolci lacustrine deposits

#### L. Bonfiglio, G. Mangano

The excavation of the Acquedolci deposits has contributed significantly towards a better understanding of the taphonomic conditions of *Hyppopotamus pentlandi* deposits in Sicily. Acquedolci is located on the Tyrrhenian Sea, on the northern flank of the Nebrodi range, where carbonatic outcrops of the Longi Taormina nappe overlie the Monte Soro Flysch tectonic unit.

Carbonatic outcrops are limited by vertical cliffs of tectonic origin and cut by numerous marine terraces. The widest terrace is located between the altitudes of 130 and 60 m a.s.l.; an older terrace is located at the altitude of 200-180 m a.s.l. and a younger one is

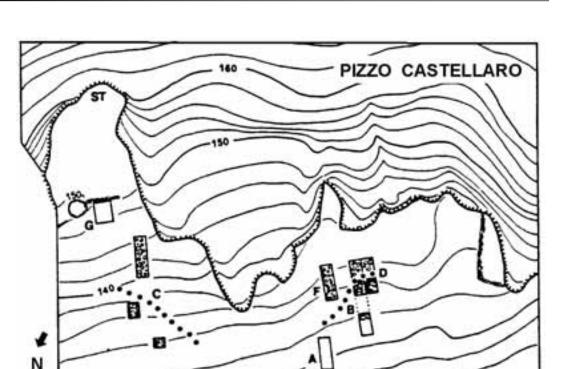


Figure 6.2 - Location of the excavation trenches at Acquedolci (A-G); ST: the S. Teodoro cave; dark circles show the separation of the coarse detritus (near the cliffs) and the silty portion of the lacustrine deposits; height: meters above sea level. (From Bonfiglio 1995, modified)

found at the altitude of 30-25 m a.s.l. The lacustrine deposits lie in the steep slope between the Northern high vertical cliffs of the Pizzo Castellaro carbonatic massif and the widest terrace extending northward. The S. Teodoro cave is situated on the vertical cliffs. The gravels and silty laminated lacustrine deposits with vertebrate remains overlie beach gravels and a wave-cut platform located at 131 m a.s.l. The vertebrate bearing deposits, the abrasion platform and the beach gravels are in turn cut by the younger Tyrrhenian abrasion platform which in this area presents its inner margin at an altitude of 105 m a.s.l. (Bonfiglio 1992 b).

Remains of hippo and deer come from a drilling site located north of the lacustrine deposits, which reached the Tyrrhenian abrasion platform below the continental sterile covering. At Rocca Scodonì, East of Acquedolci, a similar faunal assemblage overlies the Tyrrhenian abrasion platform (Figure 6.1).

Extensive stratigraphic investigations and excavations carried out during the years 1982-1987 brought to light

late Middle Pleistocene lacustrine deposits containing thousands of Pleistocene vertebrate remains. The widely prevailing bones of *Hippopotamus pentlandi*, the endemic Sicilian hippo, are associated with scarce and fragmentary bones of *Cervus elaphus siciliae*, *Ursus* cf. *arctos*, *Canis lupus*, *Testudo* cf. *hermanni*, which are scattered through the entire depth of the lacustrine deposit (Bonfiglio 1992 b; 1995). One specimen of *Lithodomus* sp. has been collected; it had fallen from the limestone cliffs, which are burrowed by lithodome holes. The lacustrine deposit was originally at least 14 m thick.

Seven trenches have been excavated, extending over 104 m² (Figure 6.2) Detailed excavations and mapping of the Acquedolci deposits have shown that they are the site of an ancient lacustrine basin located on a coastal plain extending at the base of steep limestone cliffs. Taphonomic characters suggest an autochthonous bone assemblage.

The insight obtained on how Acquedolci bone deposits formed has implications for the study of

environmental deposition of Pleistocene mammalbearing deposits in Sicily. Palaeontological, stratigraphic and sedimentological evidence suggests an unusual depositional environment in which a slope talus was accumulating on the edge of a lacustrine basin over a relatively large interval of time. The isolated remains of terrestrial animals, such as cervid, ursid, canid, may reflect animals which died close to the ancient lacustrine basin. Due to the spectacular abundance of fossil bones in the lacustrine deposit at Acquedolci, in the richest areas (trenchs B, D, the bottom of trenceh F) they have been preserved in situ, in order to organize a field Museum.

Lithological characters

The following sedimentation units have been recognized, from bottom to top (Figure 6.3; 6.4):

a - sterile beach gravels made up of sandstone and quarztarenite from the Monte Soro Flysch and subordinate fragments from the carbonatic substrate. A wave-cut platform is preserved on the bottom of trench F overlain by flattish pebbles and limestone boulders which show flat upper surfaces.

b- gently sloping subaerial surface, having a detritic

cover containing scarce and fragmentary vertebrate remains (*Hyppopotamus pentlandi*, *Cervus elaphus siciliae*).

c – lenticular greenish-black shales, containing scarce vertebrate remains (*Hyppopotamus pentlandi, Cervus elaphus siciliae, Testudo* cfr. *hermanni*).

d – slope deposits consisting of graded coarse rounded quartzarenite pebbles and carbonatic angular fragments. The pebbles range from very coarse (1 m) to sand size and come from the sedimentary cover of the older terrace. Scarce vertebrate remains have been found.

e – Hippopotamus pentlandi bearing a lacustrine deposit which includes a coarse detritic (e2) and a silty (e1) portion). Sandstone and quartzarenite round pebbles are strongly prevailing near the cliffs while the northward extending part of the lacustrine deposit, mostly destroyed by erosion, consists mainly of silty sediments composed of thin laminated layers. The lithological characteristics are those of a lacustrine basin located at the base of a steep slope, where coarse gravels are not brought by a river or produced from the abrasion of the coast, but are the



Figure 6.3 - SE-NW (a) and E-W (b) sections of trenches B and D; A, B, squares (side 1 m); height: meters above sea level. For letters, see the text. (From Bonfiglio 1992 b, modified)




Figure 6.4 - SE-NW (a) and E-W (b) sections and plan (c) of trench F; ca: carbonatic substrate; a: carbonatic blocks of the abrasion platform; AB, squares (side 1 m); height above sea level. For letters, see the text. (From Bonfiglio 1992 b, modified)

product of slope deposition. Characteristic features of talus sedimentation are absent, such as grain size increasing towards the lower parts and absence or scarcity of clay matrix. The aquatic environment has prevented the pebbles and fragments from being selected by gravity. The silty laminated sediments, together with the strongly prevailing hippo remains, are also evidence of an aquatic environment. The high frequency of hippo remains argues against floods as the mechanism of accumulation, since flood waters would be expected to act as a transport agent not selective with respect to taxonomic identity. The abundance of the silty and clayey matrix in the coarser part of the deposit and the fossil bones setting

are evidence of a low energy environment and/or stagnant water.

Units f, g, h, i provide evidence for recognizing the drying-up of the lacustrine deposits in a later period and their cutting by the subsequent Eutyrrhenian marine cycle, up to the establishment of the present morphological conditions.

#### Taphonomic features

A study of the taphonomic parameters (sensu Badgley and Beherensmeyer 1980; Badgley 1986) such as spatial distribution of the fossils within the bone beds, degree of skeletal articulation, orientation of the fossil material at the site, bone modification features and skeletal part composition, provides a means to determine the biological and sedimentological processes that influenced the formation and preservation of the bone-bearing deposits.

#### Spatial distribution

In the lacustrine deposit at Acquedolci, fossil bones are distributed throughout the entire layer. In the gravel portion, bones can be found lying in the spaces between pebbles and limestone fragments. The greatest concentrations of bones are found in the silty portion, where they are clustered and densely piled. Bones range in size from complete metapodials and podials to complete but fragmented limbs, scapulae, pelvises, skulls, jaws. Sizes vary in both facies. Adult specimens are found together with juvenile and less frequent infantile remains. Less dense elements, such as vertebrae, ribs, are together with heavy bones, such as skull, jaw, scapula, pelvis. Though extremely concentrated, the fossil bones at Acquedolci were not accumulated by mass deaths; the setting of the associated species bones argues against mass deaths, since mass deaths would be expected to involve all the species present at the time in the same way. The density of the bone deposit suggests that the bones accumulated over a relatively large interval of time.

Skeletal articulation.

The high density of fossil bones belonging to the same species (*Hyppopotamus pentlandi*) prevents a reliable identification of complete articulated skeletons. Partially articulated skeletal elements have been recognized, representing the partial remains of single individuals, as inferred from either the presence of articulated material or the close fit of adjacent body parts having the same size, such as: an axe and several cervical vertebrae lying nearby a skull; ranges of lumbar vertebrae lying in succession. In a complete skull belonging to an adult individual, found lying near a jaw, the degree of wear of the upper and lower molars suggests that the skull and jaw belong



to the same individual. A complete palato-maxillary arch underlies an overturned mandibular arch. A right femur lies parallel and close to a left one of the same size. A complete pelvis was found with the pairs of ischium and ilium lying preserved on both sides of the pubic symphysis. Numerous juvenile metapodials, such as a juvenile femur, are in anatomical connection with their not yet joined distal epiphysis. The ischium and the ilium of numerous juvenile pelvises are articulated but not joined. A set of infantile skeletal elements (jaw, molars, radius-ulna, tibia, femur, fragments of skull) come from the fissure between two boulders lying upon the wave-cut platform. This pattern can be derived within a lacustrine deposit from bloated carcasses floating for sometime after death and partially disarticulated by biological processes before their entrapment within the silty and/or the detrital bottom. The bone assemblage represents bones that were added to the deposit as skeletal "sets".

#### Orientation of fossils

The distribution and the degree of fossil orientation provide constraints for evaluating whether bones were accumulated by the current (Woorhies 1969; Macdonald and Jefferson 1985). At Acquedolci, four different orientation patterns can be recognized, deriving from different bottom conditions. In the silty portion, long bones show random orientations and lie horizontally, as also observed for flat bones (scapulae). In the gravel portion, the bones fill the spaces between the boulders and their orientation is conditioned by the size and shape of the available space. In the gravel portion near the limestone substrate (trench F), the larger bones have a pericline orientation, which is also shown by the boulders lying on the steep slope of the substrate. The bones lying on the flat top of boulders at the bottom of trench F are horizontal.

#### Bone modification

Due to the falling of pebbles and limestone fragments from the steep cliffs next to the basin, the bones exhibit a network of fractures. There is also some deformation deriving from the compression of the overlying pebbles and limestone fragments. Most of the shorter bones, such as carpals, tarsals, metapodials, are not fractured. A set of bones lying on the substrate, at the bottom of trench F, has been cut by a large overplunging limestone fragment. A network of millimetric fractures have been recognized in bones lying on the limestone substrate, where heavy processes of mineralization have also been recognized. Whole bones or those with small fractures come only from the fissures between the limestone boulders overlying the wave-cut platform at

the bottom of trench F.

Some complete ribs come from these fissures, while elsewhere they are always fragmented, as well as the only complete metapodial of *Cervus elaphus siciliae*. The vast majority of the bones show that they were not exposed subaerially, since their surface shows no cracking or flaking. None of the Acquedolci bones shows any rounding due to abrasion. The lack of abrasion on the semi-aquatic *Hyppopotamus pentlandi* remains is the result of the absence of transportation; the lack of abrasion of the associated species may be explained by the hypothesis that they come as fragments from animals living in the area.

#### Skeletal part composition

Skeletal part frequency has been considered a potential indicator of the accumulation history of bone assemblage (Woorhies 1969; Behrensmeyer and Dechant Boaz 1980). Since the skulls were greatly fragmented, the better-preserved palato-maxillay arches have been counted. Almost all the podials have already been identified and counted. For limbs, metapodials and phalanges, complete specimens have been counted, plus the number of either proximal or distal ends, according to the larger number. Juvenile and infantile remains represent approximately 8-10% of the whole. The fossil bone composition is similar to the proportions of a whole hippo skeleton. This pattern suggests that no significant transformation of skeletal proportion occurred before burial.

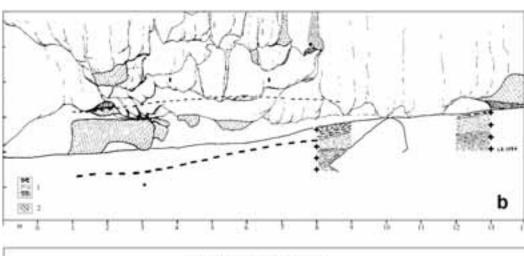
#### **Stop 2.3:**

#### S. Teodoro cave

# L. Bonfiglio, G. Mangano, F. Masini, M. Pavia, D. Petruso, U. Spigo.

The San Teodoro Cave is a landmark for the study of Upper Palaeolithic culture in Sicily, not least because of the great scientific prestige of the researchers who have been carrying out excavations and studies since the second half of the XIXth century (Anca, Vaufrey, Maviglia, Graziosi). This cave, very impressive for its huge dimensions (about 60 m long, 20 m wide and up to 20 m high), opens out in Jurassic limestone, has a relatively small entrance and a total surface of more than 1,000 m² (Figure 7.1 a).

In previous excavations the Authors distinguished an upper Late Glacial sedimentary unit, containing human feeding remains (mammal bones) associated with late Upper Palaeolithic (Epigravettian) stone artefacts, and a lower sedimentary unit (unit B in this paper) containing late Pleistocene endemic mammal remains (Figure 7.1 b) (Anca 1860; Vaufrey 1929; Graziosi 1947; Graziosi and Maviglia 1946). Within



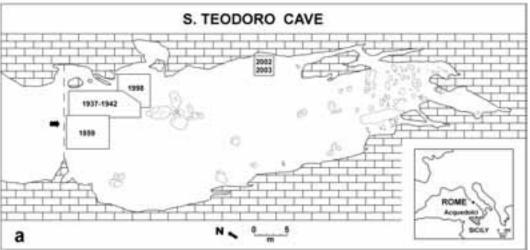


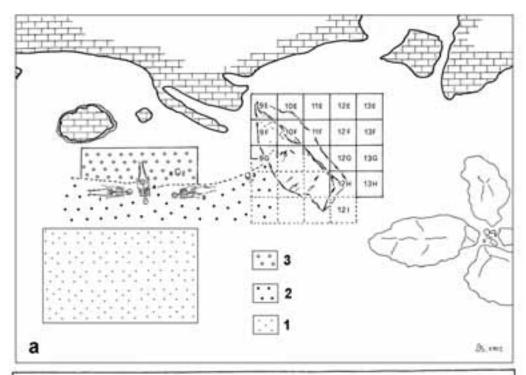
Figure 7.1 - The S. Teodoro Cave: Plan (a) where the excavation trenches are indicated and stratigraphic diagram (b). 1: unit B in the 1998 trench; 2: Remains of prehistoric bone breccias encrusting the walls; broken line, profile of the cave floor in 1942; thick broken lines: red ochre level, reconstructed by L. Bonfiglio. (From Bonfiglio et al. 2001, modified)

the prehistoric deposit, two successive cultural phases have been identified (Vigliardi 1968), which are also recognised in other Sicilian prehistoric sites where they have been dated from 14,000 to 11,000 y BP. (Radiocarbon dating, Martini 1997).

The great importance and interest of the San Teodoro Cave is also and mainly due to the presence of the first, and so far still unique, Palaeolithic burial-grounds of Sicily, which have been referred to by the authors as the oldest anthropic frequentation phase of the cave. The skulls and the exceptionally complete and well-preserved articulated skeletons of at least seven humans have been recovered, buried in the clayey sands and gravels of the lower stratigraphic

unit. (Graziosi 1947; Fabbri 1993).

Even though the San Teodoro Cave has been the object of intense episodes of human frequentation ranging from the upper Palaeolithic to the present, it still preserves a considerable part of the older, not anthropic, deposits containing Pleistocene mammals. After its discovery and first excavations by Anca (1860), and the trial pits by Vaufrey (1929), the successive excavations were aimed exclusively at the recovery of human skeletons. New excavations were carried out during 1998, 2002 and 2003, devoted to the reconstruction of the stratigraphy of cave deposits and to deeper research into the faunal assemblages. Since only scattered relics of anthropic Epigravettian



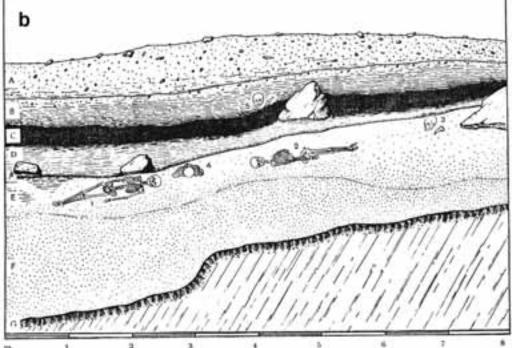


Figure 7.2 - The S. Teodoro cave: arrangement of Late Palaeolithic burial-grounds according to Graziosi (1947, Figure 1) (b) and position of the burial-grounds with regard to 1859 (1), 1937 (2), 1942 (3) and 1998 trenches (reconstructed by L. Bonfiglio). The large boulder inside the 1998 trench is seen on the right side of Figure 1 by Graziosi (1947).

Methods



soil had been preserved to date, the new trenches have been excavated mainly in older deposits. The results of the recent excavations offer new contributions concerning the history of Pleistocene mammal populations of the island and provide original taphonomic aspects (Bonfiglio et al. 1999).

A grid of squares (1m x 1m) identified by surface co-ordinates (numbers and cap. letters) have been superimposed on the cave floor, starting from the entrance and proceeding towards the inner part of the cave. The letters start from M, indicating the squares immediately eastward of the major axis set at the centre of the cave. Two excavation trenches were located on the eastern side of the cave. The 1998 trench was located on a square surface of 25 m² (coordinates 9 to 13 and E to I) and partially included the area excavated by Graziosi and Maviglia, refilled by

the same authors with sediments resulting from the dig. (Fig 7. 1 a). The 2002/2003 trench was located on the eastern side of the cave on a square surface of 9 m<sup>2</sup> (co-ordinates 30 to 32 and A to C). The 2003 excavations are still in progress.

The depth co-ordinate, reported for cuts and significant specimens, starts from a landmark (quote '0') marked on the eastern side wall of the cave. Each square of surface has been deepened by cuts of about 10 cm. The material extracted is therefore identified according to surface (square) and depth (cut) co-ordinates. All the sediments resulting from cut units was first dry-sieved and then screen washed on a 2 mm mesh. Sediment samples for pollen, lithological and micromorphological analysis were also collected.

Finally, reworked sediment extracted from the Graziosi and Maviglia trench was also sieved,

Species	Lower unit		Upper unit			Unit B	
	Anca 1859 X	Graziosi 1947 X	Vaufrey 1929 X	Anca 1859	Graziosi 1947	Vaufrey 1929	Excavations 1998-2003
Crocuta crocuta spelaea	X	X	X				X
Canis lupus							X
Vulpes vulpes			X			X	X
Elephas mnaidriensis	X	X	X				X
Cervus elaphus siciliae	X	X	X				X
Bos primigenius siciliae	X						X
Sus scrofa	X			X	X	X	X
Equus asinus hydruntinus		X		X	X	X	X
Bos primigenius					X	X	
Cervus elaphus				X	X	X	
Erinaceus cf. europeus							X
Apodemus cf. silvaticus							X
Microtus (Terricola) ex gr. savii							X
Crocidura cf. sicula							X
Rodents	X						
Chiroptera							X
Columbia livia /oenas							X
Falco columbarius							X
Falco tinninculus							X
Pyrrhocorax graculus							X
Pyrrhocorax pyrrhocorax							X
Caradriiformes							X
Corvidae							X
Passeriformes.							X
Hyla gr. H. arborea							X
Rana sp.							X
Bufo viridis							X
Podarcis sp.							
Gekkonidae							X
Testudo sp.							X
Anura							X
Amphibians	X						

Table 7.1 - The S. Teodoro cave: faunal composition of upper and lower units according to previous excavations, compared with 1998 results. (From Bonfiglio et al. 2001, modified)



since the very abundant skeletal remains and stone artefacts left by these authors during their work, even though the indications of their stratigraphic position have been lost, still maintain their value as historic documentation.

Stratigraphic and faunistic data

In the 1998 excavation trench a large limestone boulder, with a flat upper surface and NE-SW elongation, made it possible to separate the part of the deposit in situ from that already involved in previous excavations (Figure 7.2 a). This boulder was clearly reported also in Graziosi's stratigraphic section (1947) (Figure 7.2 b). At the intersection between the 1998 northern wall with the eastern limit of the Graziosi excavations, a section of the red ochre level which covered the burials, an exclusive peculiarity of Palaeolithic burial ritual at S. Teodoro, was exposed. In some squares only (9 F, 9 G and 13 H) relics of the archaeological layers were present. The 1998 excavations involved the sediments of the lower (pre-Late Glacial) unit, to a total depth of about 1.50 m. Lithology and fossil content is fairly uniform along all the investigated depth. The sediment is prevalently clayey sand, yellowish in the upper 50-60 cm and then

Vertebrate remains are scattered within all the excavated levels. Skeleton remains of large mammals are fragmented and not articulated. The material resulting from washed samples of sediment consists of a large number of mammal bones and hyena coprolite fragments, small vertebrates (rodents, insectivores, bats, birds, amphibians and reptiles), small gastropods and seeds. Tab 7.1 gives the list of the taxa collected from unit B, and taxa which have been listed in the stratigraphic description of previous papers.

grey-greenish in the deeper part of the deposit.

Taphonomy and Biochronology

The 1998-2002 research in the San Teodoro Cave has supplied new data regarding the taphonomy and biochronology of Quaternary mammals in Sicily.

The abundant and varying evidence of cave frequentation by spotted hyena populations is at present the most prominent taphonomic feature of this deposit. This evidence consists in the occurrence of several *Crocuta* skeletal elements (skull, teeth, limb bones), an impressive quantity of coprolites, and in ubiquitous traces of crushing, gnawing, chewing and digestion that have been detected in almost all the large mammal remains (Marra and Bonfiglio 2002). In the bone assemblage of the San Teodoro cave, large mammal skeletal elements were accumulated by *Crocuta crocuta spelaea*, which damaged the main part of the bones. The unusual taphonomic features

related to hyena frequentation during the deposition of Unit B are more or less identical to those associated with continental African and European cave deposits. These taphonomic features are at present a novelty for insular environments and apparently reinforce the scant insular character of ecological conditions related to this new faunal complex. The most important issue concerning the fauna is the occurrence of non- endemic micromammals and of Equus hydruntinus associated with endemic large mammal taxa, survivors of the E. mnaidriensis F.C. The fossorial habits of the savii vole strongly suggest that its dispersal across the Messina Straits occurred through an emerged land bridge, probably during a low stand stage. Pollen from coprolites depicts a glacial landscape that included steppes of Poaceae, Artemisia, Ephedra, Chenopodiaceae, Asteraceae, Pinus, Cupressaceae. Lower percentages of pollen of mesophilous taxa (Quercus, Betula, Abies, Alnus, Pistacia, among others) suggest the existence of nearby refugia of temperate and Mediterranean vegetation (Yll et al. in press). The assemblages of the "S. Teodoro cave - Pianetti" F. C., have not yet been dated radiometrically. The most likely time interval for this Faunal Complex seems to be from early IOS4 to IOS2.

#### DAY 3

#### **Stop 3.1:**

#### Monte Pellegrino

#### V. Agnesi, C. Conoscenti, C. Di Patti

#### Geological and Geomorphological setting

Monte Pellegrino is an isolated relief and forms part of the Palermo Mountains. It is made up of a carbonatic rock succession (upper Trias – Eocene), belonging to three different stratigraphic series (Montanari 1965) referable to a platform palaeogeographic domain. These deposits are deformed and faulted due to the Neogenic orogenic phases and to the Plio – Pleistocene tectonic events that involved the whole complex of the Monti di Palermo.

The geomorphological setting of Mount Pellegrino consists of structural forms, originating from surface waters, karstic, and coastal, and other forms produced by slope and planation processes (Figure 8.1).

Structural control had a primary role in the morphological evolution of Monte Pellegrino, influencing the genesis of the different forms either in a direct way, due to tectonic movements, or in an indirect way, due to selective erosion. The tectonic forms are represented by several degraded fault scarps



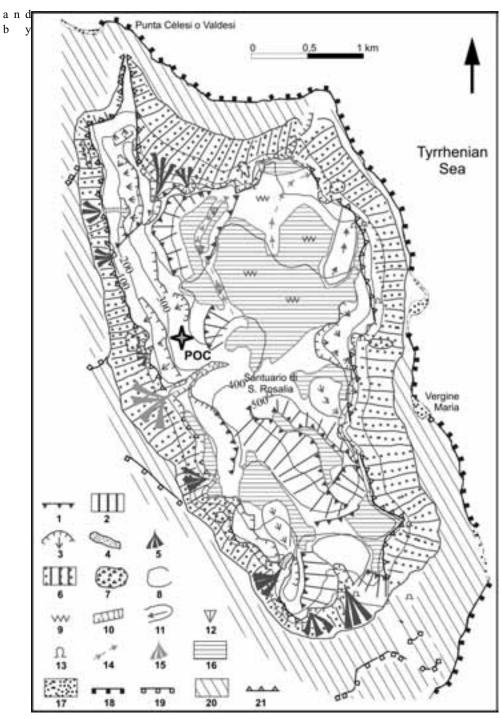


Figure 8.1 - Geomorphological map of Monte Pellegrino. 1) scarp edge or fault step, 2) fault slope, 3) fall niche, 4) debris flow, 5) debris cone, 6)debris talus, 7) landslide debris, 8) open doline, 9) karren, 10) fluvio-karst canyon, 11) dead valley evolved to open doline, 12) swallow hole, 13) karst cave, 14) dead valley, 15) alluvial fan, 16) sub-horizontal surface, 17) actual beach, 18) active marine scarp, 19) inactive marine scarp, 20) marine-cut terrace, 21) inactive sea cliff.



ancient sea-cliffs, structurally controlled, that border the relief and have retreated in respect to their former positions.

The morphologies originating from surface runoff waters are mainly valleys and relict riverbeds. Nowadays the surface washout waters are responsible for the removal of the eluvial covers and of the slope deposits outcropping along the flanks or in the mountain-top areas. Among the forms influenced by the surface runoff waters the Valle del Porco canyon can be noted, produced by a combination of fluvial and karstic processes.

The epigean karstic forms are represented by open dolines and karren. The main hypogean forms are represented by caves and sinkholes.

The coastal processes played a role of great importance in the evolution of the peripheral areas, deeply influencing the present morphology of the relief edges. Owing to the emersion of the fault planes, responsible for the configuration of the Monte Pellegrino structural high, were reworked by the erosion of the Pleistocene sea that formed sea cliffs affected by parallel regressions. Moreover three orders of marine terraces are present, represented by abrasion surfaces separated by moderate erosion scarps. The ancient sea cliffs have been modified by rock falls and by weathering processes; the rock falls led to the creation of wide semi-circular niches, commonly set up in the intersection of faults or fracture systems with sub-vertical scarps; the weathering processes, aided by the mechanical decomposition of the rocks, gave rise to the formation of talus slopes and debris cones. The sub-plain surfaces of the top areas, presenting similarities with those present in the Apennine chain and indicated as "sub-horizontal surfaces" by Di Maggio (2000), are clearly forms of erosion due to continental phases. The planation processes that shaped such morphologies probably acted during standing phases of the erosion base level. In the Monte Pellegrino area, the sub-horizontal surfaces form a regular altimetric succession produced by the combination of areal erosion and the relative lowering of the erosion base level. The erosion processes, primed by the definitive emersion of the relief during the Early Pleistocene, led to the gradual dismantling of the Neogenic terrigenous deposits that had formerly covered the carbonatic substrata. The hydrographical system, which had originally developed on the clayey deposits, today completely eroded, is now superimposed on the carbonatic rocks as a consequence of the lowering of the base level. This gradual drop produced the sub-horizontal



Figure 8.2 - View of the POC (Pellegrino occidentale) site.

surfaces sequence. During these phases and the high stand periods, the marine erosion processes cut the coastal areas forming a succession of marine terraces (Lucido 1992).

#### Monte Pellegrino fossil vertebrates

In 1886, the Marquis Antonio De Gregorio discovered a vertebrate-bearing deposit on the top of Mount Pellegrino, containing a fossil fauna different from those yet known in Sicily and in the Mediterranean area. De Gregorio (1886) gave the following list of the taxa:

Pellegrinia panormensis, De Gregorio Mustela arzilla, De Gregorio Lepus (Oryctolagus) cuniculus Linnaeus Mus piletus De Gregorio Lacerta viridis Linnaeus

In 1925, after the finding of new specimens, De Gregorio revised the faunal assemblage of Mount Pellegrino, giving the following list:

Pellegrinia panormensis De Gregorio Mustela (Mustelercta) arzilla De Gregorio Lepus n. sp.

Myoxus melitensis Adams (var. piletus)

At present the following taxa have been recognized in the faunal assemblage of Mount Pellegrino (Di Patti and Fiore 1998):

Mustelercta arzilla (De Gregorio, 1886) Pellegrinia panormensis De Gregorio 1886 Hypolagus sp.

Eliomys (Maltamys) cfr. gollcheri (De Bruijn, 1966) Apodemus maximus Thaler, 1972

Lacerta viridis Linneo, 1758

Asoriculus burgioi, Masini & Sarà, 1998

Testudo graeca???

The fossiliferous site found on the top of Monte Pellegrino was completely removed by De Gregorio during the period between 1886 and 1925. In 1972

2004

Thaler signaled a new fossiliferous site on the western side of Mount Pellegrino, which contained new taxa, such as Leithia n. sp. and Apodemus maximus Thaler. In recent years a new deposit, containing very scant fossil remains, has been discovered on the western flank of the mountain named the "Pellegrino falde" and "POC" ("Pellegrino occidentale"; Figure 8.2). This new site probably represents the only preserved evidence of the Monte Pellegrino Pleistocene faunal assemblage. For its great scientific interest this site is being proposed as a "palaeontological site" by the Department of Geology and Geodesy of Palermo University. The Monte Pellegrino faunal assemblage is the oldest Quaternary fossil record of Sicily known so far and is documented only in the very restricted geographic area of Monte Pellegrino, close to the town of Palermo. The faunal assemblage was recovered from soil deposits infilling karst fissures.

The taxa of the Monte Pellegrino faunal complex have been considered indicative of a Late Pliocene - Early Pleistocene age by Thaler (1972), although Burgio and Fiore (1997) considered it to be Early Pleistocene (late Villafranchian).

The poorly diversified fauna includes species with different degrees of endemism and of different geographic affinity, indicating a polyphasic origin. Since the first report by Thaler (1972) some of the taxa have been revised more recently, but our knowledge of this very peculiar and intriguing faunal assemblage is still not exhaustive.

Mustelercta arzilla is one of the two mustelids contained in the Sicilian Pleistocene faunas. The other, Lutra trinacrie, is an otter recovered from the Poggio Schinaldo cave (Cinisi - Palermo) and at Contrada Fusco (Syracuse), and belongs to the Elephas mnaidriensis faunal assemblage. The specimen of Mustelercta arzilla collected by De Gregorio comes from the deposit located at the top of Mount Pellegrino and is the size of a big marten. Recent studies based on comparisons among the closest fossil mustelids brought Burgio and Fiore (1997) to consider valid the genus Musterlecta proposed by De Gregorio (1925), supporting the priority of this generic name instead of the fossil genus Pannonictis proposed by Kormos (1931). Musterlecta was diffused in the whole of Europe during the Plio - Pleistocene and also occurs in central Italy in deposits dated Lower Pleistocene. Hypolagus sp. was described only by Thaler (1972) who, owing to a lack of sufficient finds, attributes the specimen from Mount Pellegrino to the genus Hypolagus, widespread in all of Europe during the Villafranchian. The subsequent discovery in the "POC" deposit of several remains, such as many mandibles with teeth and, especially, a skull, which probably represents the only known skull of this genus, will certainly lead to a specific determination. At present, only the generic attribution given by Thaler



Figure 8.3 - Skull and mandible of Pellegrinia panormensis.

can be confirmed and it can be hypothesised that the Monte Pellegrino specimen is on the evolutionary line of the European forms *Hypolagus beremendensis* and *H. brachygnatus*, both of Hungarian origin and also found in some Italian localities.

Asoriculus burgioi. This shrew is about twice as large as the Asoriculus representatives from the mainland but, apart from this, is not very different from them (Masini and Sarà 1998). Asoriculus is well documented in Europe from the early Pliocene, and it has also been found recently in northern Africa, in upper Pliocene - lower Pleistocene deposits (Geraads 1995; Rzebik-Kowalska 1988). This find complicates the palaeobiogeographical picture, making any hypothesis of its geographic provenance more uncertain.

The endemic dormouse *Leithia* nov. sp. was quoted by Thaler (1972), but this taxon has not been studied in detail. There is, however, a certain consensus in literature, regarding it as one of the direct precursors of the better known and better described *Leithia* and *Maltamys* from the middle to late Pleistocene of Sicily and Malta (Zammit Maempel and De Bruijn 1982). These forms have been assigned to the tribe *Eliomyini* and, according to some authors, are the direct offspring of a taxon, no better identified than *Eliomys* sp. (Daams and De Bruijn 1995). These authors considered *Leithia* and *Maltamys* as relics of a scarcely known older (Messinian) population phase which remained isolated in the Sicilian Maltese archipelago for the entire Pliocene and most of the

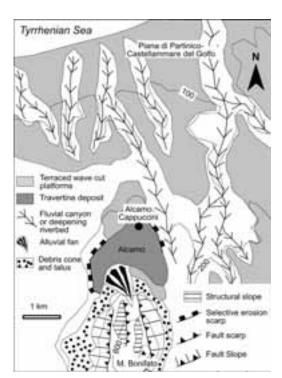


Figure 9.1 - Geomorphological sketch of Alcamo area.

Quaternary. *Maltamys* sp. is the only taxon occurring also in the younger Faunal Complexes of Sicily. It is the smallest dormouse recovered from the Siculo-Malthese archipelago. According to Petruso D. (2002, unpublished dissertation) the morphology of teeth and mandible of the specimen from Mount Pellegrino are to be attributed to the most primitive form of the genus.

The presence of *Pellegrinia panormensis* in the Monte Pellegrino assemblage is enigmatic (Figure 8.3). This rodent was described by Thaler (1972) as a strongly endemic form belonging to Ctenodactylids, a rodent family that nowadays has an exclusively African distribution (Jager 1971). Ctenodactylids probably originated in Asia in the Oligocene; the oldest African representative of the family dates back to the middle Miocene (Locality Beni Mellal). Ctenodatilids are also known from Sardinian deposits of lower Miocene age. According to Thaler *Pellegrinia* has derived the characteristics of the African stock of Ctenodactylids, thus indicating a dispersal from that region. Again, a Late Miocene (Messinian) age has been cited for this dispersal.

The information derived from the poorly studied *Apodemus maximus* is limited to the observation that this mouse is more than twice as large as the

living Apodemus sylvaticus. The size increase, comparable to that observed in Asoriculus, indicates that this taxon underwent a certain amount of differentiation in insular conditions. A. maximus can be morphologically related to the living species A. mystacinus and to the genus Rhagapodemus which are in turn on the evolutionary line of the large sized species widespread in all Europe during the Pliocene. The composition of the Monte Pellegrino fauna unique for the Mediterranean islands - suggests it may have been derived in part from an older, not locally known, population phase (Messinian age ?; Azzaroli and Guazzone 1979) and partially from younger dispersals from Europe.

#### **Stop 3.2:**

#### Alcamo Cappuccini

#### V. Agnesi, C. Di Maggio, C. Di Patti Geological and Geomorphological Setting

Alcamo is located at the foot of Monte Bonifato on the northern flank, an isolated carbonatic relief that reaches the height of 825 m a.s.l.

The built up area is developed on a slightly sloping plateau which extends for more than 2 km², between the heights of 200 and 300 m a.s.l., connected with the hilly or sub-horizontal areas of Piana di Partinico and Castellammare del Golfo.

The geological setting consists of a pile of tectonic units folded and thrusted, deriving from the Neogenic deformation of carbonatic and pelagic rock successions dated upper Trias – Tortonian, and by terrigenous covers of Tortonian - lower Pliocene (Catalano and Lo Cicero 1998). A thick wedge of Quaternary deposits, either marine (conglomerates, arenaries and clays) or continental (aeolian, fluvial and colluvial deposits) lay, on the Tertiary – Mesozoic rocks at a maximum thickness of about ten meters (Mauz and Renda 1991).

The geomorphological setting of the area is characterized by relief forms referable to coastal, tectonic and morphoselective processes as well as surface run-off waters and gravity (Figure 9.1).

The most significant morphological element is the marine abrasion platform constituting the sub – plain area on which the town of Alcamo is built. It is a slightly north immerging planate, whose origin is due to the abrasive action of the Pleistocene sea that, in the past, stationed at relatively higher levels than the present ones; this sea slowly produced a sub – plain surface, cut here on the Tertiary – Mesozoic substrata, and at the same time gave origin to conglomeratic and arenitic deposits of neritic and beach environment.



Figure 9.2 - Alcamo Cappuccini: karst fissure open in the travertine.

The inner edge of the terrace is buried under a pack of talus debris; however, its height can be hypothesized as about 350 m a.s.l. The abrasion platform is obviously older than the travertine deposits, to which Bada et al. (1991), on the basis of aminostratigraphic data, attribute an age of about 500,000 years b.p.

The surrounding hilly areas are characterized by a landscape of moderate rounded reliefs with non-uniform and slightly inclined slopes, cut by frequent rivers, subject to intense washout processes and disrupted by several landslide movements. The first one of these processes is certainly posterior to the gradual withdrawal of the sea from these areas and subsequent to the phases of sea level high stand (early Pleistocene – late Pleistocene).

This erosive action may be responsible for the partial or total dismantling of the ancient coastal forms and for the present geomorphological setting of the examined areas.

Nowadays only the ancient sea platform at the town of Alcamo is preserved, together with the more recent and extended terraced areas located at lower heights along the coastal sectors, referable to isotopic stages 5, 7 and 9. A gradual uplift tendency of the area was



Figure 9.3 - Travertine cast of brain of E. falconeri from Alcamo.

estimated with rates between 0.14 and 0.25 m/ky (Mauz et al. 1997).

Several small trough-shaped valleys can be pointed out among the landforms of the hilly sectors, as well as frequent canyons, deepening riverbeds, landslide bodies and also a few patches of erosional glacis on soft rocks.

The northern Monte Bonifato flank is characterized by landforms influenced mainly by the structure. In this sector, due to the presence of highly conservative carbonatic rocks, either tectonic forms are preserved, such as wide fault scarps and slopes (Hugonie 1982), or forms due to morphoselection, such as structural slopes.

The edges of the travertine table and of the more cemented underlying arenitic - conglomeratic deposits are affected by selective erosion scarps, a few meters high. These scarps are caused by the superimposition of relatively "hard" rocks (travertines) on "softer" rocks (clays).

Moreover, along the slopes of Monte Bonifato



Figure 9.4 - Giant terrestrial tortoise from Alcamo: inner cast of the carapace.



talus, debris cones and alluvial fans are present, due respectively to gravitative processes like debris falls or rock falls and to mass movements.

#### Alcamo fossil vertebrates

The exploitation of travertine quarries at Alcamo can be dated back to the XIV century, as testified by its historic buildings. From the beginning of the extractive activity, several casts of fossil mammals were collected from the travertine and utilised by quarrymen as gifts and ornamental objects. Around the nineteen-seventies these casts were recognized as fossils, giving the site an important scientific significance. Meanwhile, however, most of the fossils were destroyed during the centuries-old quarry activity.

From 1928 onward Ramiro Fabiani, the director of the Geological Museum of Palermo University, collected fossil remains coming from the Alcamo travertines, especially from the area known as Contrada Fontana della Pietra.

A collection was formed through periodical investigations of great scientific value both for the importance of the finds and for their fossilisation conditions.

In Contrada Alcamo Cappuccini (Figure 9.2) Burgio and Cani (1988) found the first stratigraphic data, which contradicted the previous ideas on the chronological succession of elephants in Sicily and assigned an age to *Elephas falconeri* superior to that of *E. mnaidriensis*.

As a matter of fact, the faunal assemblage contained in the travertine formation belongs to the *Elephas falconeri* Faunal Complex, while the fossils coming from "red soils", which infill some karst fissures open in the travertine (Figure 9.2), belong to the *Elephas mnaidriensis* F.C.

The faunal assemblage collected from Alcamo travertine contains, beside the pygmy elephant, remains of the giant dormouse *Leithia melitensis*, and a giant terrestrial tortoise (Testudininei indet., Delfino M. 2001, unpublished PhD dissertation) and the gastropod *Helix mazzulli*.

Skeletal elements of *E. falconeri* represent nearly the entire skeleton; two brain casts have also been recovered, one of which inside its skull. The encephalic convolutions formed by the travertine are enhanced by a white patina (Figure 9.3).

The giant terrestrial tortoise is represented by an almost complete interior mould, fragments of the plastron, limb bones and several hundred eggs

(Figure 9.4).

Several vegetal remains (branches, trunks, pinecones and needles) also come from the Alcamo travertines. At Contrada Cappuccini, a wide fissure contains remains of *Elephas mnaidriensis*, *Hippopotamus pentlandi*, *Cervus elaphus siciliae*, *Bos primigenius siciliae* and of the endemic dormouse (*Maltamys wiedincitensis*).

#### DAY 4

#### Capo San Vito Peninsula (Stops 4.1 – 4.4) F. Masini, D. Petruso, C. Di Maggio

Capo San Vito Peninsula, the northernmost sector of the Trapani Mountains, has long been involved in geological, geomorphological and palaeontological research.

The earliest studies (Fabiani and Trevisan 1940) gave generic geological information about the area; it was only from 1970 that the peninsula was investigated in more detail (Broquet and Mascle 1972; Giunta and Liguori 1972; Catalano and D'Argenio 1982; Abate et al. 1991). Over the last decades, geomorphological and palaeontological investigations have been carried out and are still in progress. In particular, morphoevolutionary models related to gravitative slope processes (Agnesi et al. 1995) and to Pleistocenic coastal dynamics have been proposed (Antonioli et al. 1998a, 1998b; Di Maggio et al. 1999). Mauz et al. (1997), who studied the upper - middle Pleistocene deposits of the Castellammare del Golfo area and the Capo San Vito Peninsula, added palaeontological and stratigraphic data (figs. 10.1, 10.2). Eventually, analysis of the different continental deposits and the results of an excavation carried out on the "K22" fossiliferous site, made it possible to recognise the presence of fossil mammal assemblages belonging to the main Sicilian Faunal Complexes. On the basis of this data a correlation of such deposits was proposed, the marine terraces with the North Atlantic δ<sup>18</sup>O isotope variation curve (Di Maggio et al. 1999; Figure 10.3).

The purpose of the excursion is to highlight the complex relations among the eustatic fluctuations, neotectonic and quaternary deposits, in order to propose a model of palaeogeographic reconstruction. Particular attention has been focused on the Piana di Sopra and Piana di Castelluzzo areas, which represent important sectors for the presence of well-preserved quaternary deposits with fossil vertebrates, marine terrace succession and much evidence of neotectonic activity.



#### Geological features

The Capo San Vito Peninsula Mountains, forming the north-westernmost sector of the Sicilian chain, are formed by the overlapping of different tectonic units overthrust with eastern and south-eastern vergence. Such units mostly consist of carbonatic or carbonatic – pelagic rock successions dated upper Triassic – middle Miocene. A Miocene orogenic phase stacked such units and a disjunctive and transcurrent tectonic dissected them during the late Pliocene – early

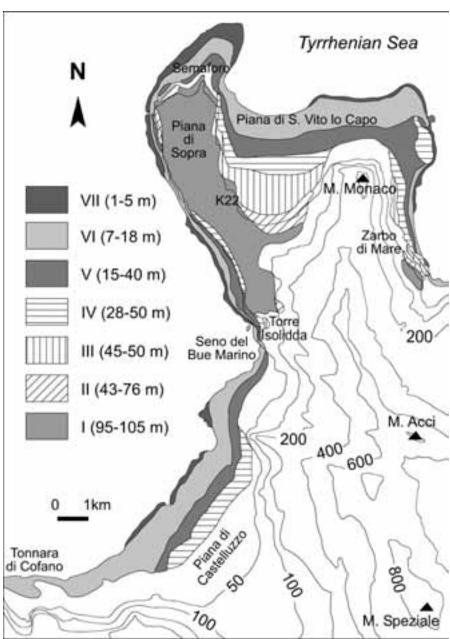


Figure 10.1 - Distribution of marine terraces in the northern extremity of the San Vito Lo Capo Peninsula and in the Piana di Castelluzzo, trip itinerary and location of stops. The heights of the inner edge of the various order terraces are reported in the legend (modified from Di Maggio et al. 1999).



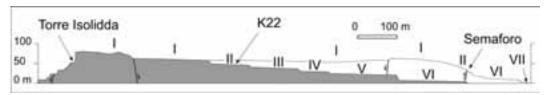


Figure 10.2 - Schematic section of the terraced succession of Piana di Sopra (white) and Piana di San Vito lo Capo (grey) areas. Modified from Di Maggio et al. 1999.

Pleistocene (Oldow et al. 1990; D'Angelo et al. 1997).

In particular, in the Piana di Sopra area, in the north - western sector of the Capo San Vito Peninsula (Figure 10.1), the Mesozoic – Tertiary substrate consists, from bottom to top, of calcilutites and nodular marly calcisiltites with ammonites (Dogger – Malm), calcilutites and marly calcisiltites with chert (Titonic - lower Cretaceous), calcirudites and coralgal calcisiltites (lower Cretaceous – upper Cretaceous), calcilutites and marls (Scaglia) interspersed by thin lens of carbonates (upper Cretaceous – Eocene).

Piana di Castelluzzo, on the eastern edge of the Peninsula (Figure 10.1), is made up of yellowish bioclastic calcarenites, mostly of neritic environment, bearing a rich invertebrata fauna (bivalves, gastropods, bryozoans, hexacorals, ostracods and macroforaminifera). Rocks with similar characteristics, outcropping commonly along the coastal areas of north–western Sicily, are generally attributed to the Early Pleistocene (Mauz and Renda 1991).

In the Capo San Vito Peninsula and, particularly, in the Piana di Sopra and Piana di Castelluzzo areas middle and upper Pleistocene deposits are often preserved inside karstic cavities, marine caves and wave cut notches. The deposits are mainly made up of badly stratified beach conglomerates decimetres thick, locally bearing marine invertebrates and occasionally mammals. Such sediments are followed by conglomerates, breccias, paleosols, aeolian sediments and more recent colluvial deposits, often containing vertebrates and pulmonate mollusc remains, that can be referred to different depositional cycles.

#### Geomorphological setting

The western and northern coastal areas in the Capo San Vito Peninsula consist of extensive marine abrasion surfaces located at various heights and separated by cliffs. The geomorphological setting is the result of Quaternary coastal morphogenesis that, due to the marine level fluctuations determined either by eustatic

variations or by tectonic movements, is responsible for the formation of different orders of marine terraces (Ulzega 1989; Antonioli et al. 1998a).

Di Maggio et al. (1999) identified seven order terraces with an inner edge between the heights of about 95 - 105 m, 43 - 76 m, 45 - 50 m, 28 - 50 (?) m, 15 - 40 m, 7 - 18 m e 1 - 5 m a.s.l. indicated respectively as the I, II, III, IV, V, VI and VII orders, beginning from the highest one (figs. 10.1, 10.2). This terrace succession appears complete and well preserved in the Piana di Cornino, where the different terrace orders are separated by inactive cliffs, and along the north-western coastal areas of the peninsula (Piana di Castelluzzo, Piana di Sopra, Piana di San Vito lo Capo, Zarbo di Mare). The various phases of marine high stand are also recorded by wave-cut notches and marine caves, cut in the inactive cliffs, which are frequently affected by bands of lithodomous holes and filled by marine and/or continental deposits sometimes bearing vertebrate remains.




Figure 10.3 - Chronology and Climatic stratigraphy of the interval late Pleistocene – Holocene. A.Chronostratigraphy; B. Climatic stratigraphy; C. Isotopic stages. Modified from Agnesi et al. 1997.



The terrace heights cannot be considered strictly indicative, as a result of the neotectonic activity that produced fault scarps and fragmented the area in sectors characterised by different uplift speed.

Although tectonic disturbance renders the dating of the terraces and related deposits more uncertain, the succession of events can be reconstructed on the basis of stratigraphic and palaeontological data.

The more constraining datum is represented by the presence of a rich warm - temperate "Senegalense" fauna, including Strombus bubonius (Mauz et al. 1997), in the deposits overlying the abrasion surfaces of the VI order terrace, which make it possible to attribute this terrace to the Eutyrrhenian (isotopic sub-stage 5e; Figure 10.3). According to the geometric position the VII order terrace can be attributed to the "neotyrrhenian" phase (isotopic sub-stage 5a or 5c; Figure 10.3) and the other terrace orders, locally cut in the Early Pleistocene calcarenites, are instead attributed to different phases of the marine high stand of the late early Pleistocene (?) - middle Pleistocene.

#### Mammal deposit Biochronology

in mammal deposits that are mostly preserved in morphological traps (wave-cut notches, marine caves and karst cavities) and sometimes overlay terrace deposits (Di Maggio et al. 1999). The Peninsula mammal assemblages can be attributed to the last four Sicilian Faunal Complexes (see chapter 2) so that they document the continental mammals populating the whole middle Pleistocene and late Pleistocene (Figure 10.4).

The Capo San Vito Peninsula is particularly rich

The biochronological significance of the Peninsula continental deposits can be inferred considering all the yielded data. An excavation carried out in the last decade on the "K22" fossiliferous site made it possible, for the first time, to recognise the presence, up to that time only hypothesised, of a micromammal association (two dormice and a shrew) together with the characteristic Elephas mnaidriensis fauna.

The data related to the mammal assemblages in the deposits of these localities is substantially in agreement with the age reconstruction presented above and, even if with some difficulties, make it possible to confine the age of the terraces within certain limits (Figure 10.4).

#### **Stop 4.1:**

#### "Semaforo"

This fossiliferous site was discovered during

the extraction activity of a quarry that exposed a sedimentary succession disturbed by postdepositional tectonic and located in a wave-cut notch at the height of about 45 - 47 m a.s.l. (figs. 10.1, 10.2). This cavity is cut in a more erosional horizon of marls and marly limestones ("Scaglia"), dated upper Cretaceous – Eocene, that are tectonically interposed between the Cretaceous rudistid limestones (Figure 10.5) and overlay the Titonic cherty limestones.

The Pleistocene succession (Figure 10.5) consists, from bottom to top, of a polygenic conglomerate (a) of offshore environment (0.40 - 0.60 m thick) that passes with marked contact to a pelitic continental horizon (c), well-cemented and red coloured (0.40 – 1 m thick). A thin laminated speleothem (b) outcrops at the base of the horizon of the latter. A gradual passage characterises the contact with a second continental level (d) red coloured (1.5 m thick) and irregularly cemented, containing resorption sacs, rare angular clasts and remains of pulmonate molluses and mammals such as the dormouse Leithia sp. and the elephant Elephas falconeri. The mammal assemblage is attributed to the *Elephas falconeri* F. C. dated early middle Pleistocene (Figure 10.4).

Leaving this fossiliferous site we pass through Piana di Sopra, a wide area representing a marine abrasion surface, probably polygenic in origin. This surface outcrops from 53 to 83 m a.s.l. and is referable to the more ancient marine terrace (I order; figs. 10.1, 10.2) of the peninsula dated late lower Pleistocene - early middle Pleistocene (Di Maggio et al. 1999). The uppermost part of the terrace is marked by fault scarps and steps as evidence of Pleistocene tectonic activity. Several notches and marine caves are cut on the ancient wave-cut cliff bordering Piana di Sopra, among which that of the "K22" and Semaforo sites, attributed to more recent phases of marine high stand than that responsible for the genesis of the uppermost terrace (Figure 10.2).

#### **Stop 4.2:**

#### "K 22" Site

The outcrop, represented by a karst cavity filled by 9 m thick sedimentary succession, is exposed in an abandoned quarry. Part of the continental deposit was investigated during an excavation carried out in 1994 by the Geology and Geodesy Department and the G. G. Gemmellaro Museum of Palermo University, under the supervision of the Superintendence of Trapani. The cavity, located at a height of 55 m a.s.l., is close to the eastern edge of the ancient wave- cut cliff, which contours Piana di Sopra (Figure 10.1) and today opens out on the top of this abrasion surface.




Figure 10.4 - Chronological correlation frame (\*) by Rhodes 1996; (°) Bada et al. 1991; Di Maggio et al. 1999.

The cavity, whose lower part is characterised by lithodomous holes, contains a well stratified infilling consisting, from bottom to top, of (Figure 10.6): a thin layer of coarse rounded calcareous sandstone (a) strongly cemented and pinkish coloured, filling up part of the fractures present at the base. It contains heterometric carbonatic clasts, reworked by the sea and bored by clyonid sponges, and rare marine mollusc fragments immersed in a scarce pelitic matrix. A gradual passage characterises the contact with a 0.50 m thick cemented conglomerate (b)

Figure 10.5 - Schematic geological section of the Semaforo locality outcrop. 1. calcilutite with calpionelle (Titonic - lower Cretaceous); 2. coralgal limestone (lower and upper Cretaceous); 3. calcilutite and calcisiltite with planctonic foraminifera, "Scaglia" (upper Cretaceous - Eocene); A. marine conglomerate (middle Pleistocene); B. speleothem; C. lower continental level (middle Pleistocene); D. upper continental level (middle Pleistocene); 4. fault; 5. fossil vertebrates (modified from Di Maggio et al. 1999).

containing heterometric carbonatic clasts, variably rounded, wrapped up in an arenitic pinkish matrix, locally more abundant, and remains of fish bones and marine molluscs (*Spondylus* sp., *Jujubinus* sp.). Both the clasts and the molluscs present *Clyona* boreholes. A flat contact marks the passage to an irregular level (0.30 – 0.40 m thick) of pinkish calcareous sandstone (c) that presents a vacuolated structure. Its rarely centimetric pebbles are immersed in a well-cemented arenitic matrix. An irregular erosional surface and

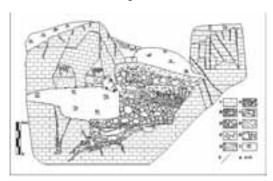


Figure 10.6 - Schematic section of the K22 locality outcrop. 1. coralgal limestone (lower - upper Cretaceous); A. sandstone; B. lower conglomerate; C. pinkish sandstone; D. upper conglomerate (late middle Pleistocene); E. orange lens (late middle Pleistocene); F. red horizon and petrocalcic level (late middle Pleistocene); G. blocks level (pleniglacial); H. brown level (late glacial - Holocene); 2. reworked material; 3. fault; 4. fossil vertebrates (modified from Di Maggio et al. 1999).

an abrupt change of facies characterise the passage to the following horizon, consisting of a polygenic conglomerate (d), 2 - 2.50 m thick. It is represented by centimetric and decimetric variably rounded grains of carbonatic and marly composition. The base of such a level yields remains of the small-sized hippo Hippopotamus cf. pentlandi. In the western part, the top of the conglomeratic horizon passes gradually to an orange silty loam level (e) 0.30 m thick, weakly cemented, containing remains of pulmonate molluscs, vertebrates and small mammals (Crocidura aff. esuae, Leithia melitensis - cartei, Maltamys wiedincitensis). A flat contact marks the passage to a well-cemented clay loam horizon, strongly rubefact (paleosol f), about 0.50 – 0.90 m thick. The horizon is characterised by polyhedric aggregation, abundant coatings, nodules of iron and manganese oxides and nodular carbonate concretions (poupées). On the eastern side, the base of the level is more cemented and represents a petrocalcic horizon, about 0.25 m thick. This unit yields remains of pulmonate molluscs, amphibians, reptiles, birds, scant remains of large mammals (Hippopotamus cf. pentlandi\_and Sus sp.) and abundant remains of small ones (Crocidura aff. esuae, Leithia melitensis - cartei, Maltamys wiedincitensis). The mammal assemblage recovered from the three latter horizons belongs to the Elephas mnaidriensis F. C., dated late middle Pleistocene - late Pleistocene (Figure 10.4). An undulated erosive surface, together with a stone line, marks the passage to the upper level and is indicative of a gap, whose long duration is inferred from the deep renovation of the mammal assemblage of the upper horizons. A block level (g) follows, 0.60 - 0.80 m thick. These heterometric calcareous elements, modelled by exogenous agents, derive from the dismantling of the Piana di Sopra Cretaceous limestone and are immersed in a red brownish pelitic - arenitic matrix characterised by polyhedric aggregation. Abundant remains of pulmonate gastropods and of micromammals are present. The small mammal assemblage, dominated by the vole Microtus (Terricola) ex gr. savii, also includes the mouse Apodemus cf. sylvaticus and the shrew Crocidura cf. sicula, while Sus scrofa e Cervus elaphus siciliae occur among large mammals. This faunal assemblage belongs to the S. Teodoro cave - Pianetti F. C. and can be attributed, according to the climatic stratigraphy, to the Interpleniglacial (stage 3; figs. 10.3, 10.4). A brown level (h) follows with a sandy - silt loam skeleton (0.60 - 0.70 m thick) that includes heterometric, mainly angular, carbonatic

elements. It contains pulmonate molluscs, small mammals (Microtus (Terricola) ex gr. savii and Crocidura cf. sicula) and large mammals (Vulpes vulpes, Sus scrofa and Cervus elaphus). The mammal assemblage is comparable to the Castello F. C., which is attributed, according to the climatic stratigraphy, to the late Pleniglacial – Late glacial (stages 2/1; figs. 10.3, 10.4). The recovery of lithic artefacts, organic matter scraps, Homo sapiens remains and abundant marine molluscs (Patella sp. and Trochus sp.) which may be explained as food remains, are indicative of anthropic frequentation. The typology of the lithic assemblage and the occurrence of obsidian artefacts show that these cultural remains can be ascribed to the late Mesolithic - earliest Neolithic (Tusa S., personal communication), and therefore the level can be attributed to the Pleistocene - Holocene boundary.

#### **Stop 4.3:**

#### Castelluzzo - Tonnara di Cofano

Along the western stretch of the coast of the Capo San Vito Peninsula (Figure 10.1) a continental succession outcrops, at a height of about 2 m a.s.l., in disconformity over a marine deposit cut by a Eutyrrhenian (stage 5e; figs. 10.3, 10.4) marine abrasion surface. The continental sequence at the bottom consists of a strongly cemented red arenitic level (0.70 m thick). It can be considered a petrocalcic horizon that presents a clastic level at the top. Angular shaped calcarenitic grains, reworked and with a sub-horizontal attitude (stone line), form this unit. Scarcely fossiliferous at the base, it is enriched with pulmonate molluscs at the top. It even shows traces of an intense bioturbation due to root apparatus. Above this there is a pelitic horizon, interpretable as a red soil. Within this level there is a lens-shaped petrocalcic horizon containing fossil vertebrates (Elephas mnaidriensis, Bos primigenius) and pulmonate gastropods. At the top of this sequence a clastic level outcrops, with decimetric elements, have a sub- horizontal attitude (stone line) and are immersed in a reddish silty matrix. The latter level bears abundant mammal remains such as Elephas mnaidriensis, the aurochs Bos primigenius and the spotted hyena Crocuta crocuta (Elephas mnaidriensis F. C.), as well as continental mollusc fragments. The total thickness of the last two horizons is about 0.70 m. The sedimentary succession is closed at the top by a brownish-red soil, 0.60 m thick, that appears



#### **Stop 4.4:**

#### Seno del Bue Marino

In this locality (Figure 10.1) a marine abrasion surface outcrops attributed to the Eutyrrhenian (stage 5e; figs. 10.3, 10.4), with the height of around 1 and 10 m a.s.l., cut on the marly calcilutite known as "Scaglia" (upper Cretaceous – Eocene). The marine and beach deposits overlaying this surface are composed of calcarenites and conglomerates containing a rich "Senegalense" fauna, among which *Strombus bubonius* and *Patella ferruginea* can be recognised.

#### Acknowledgments

To the Department of Earth Sciences of Messina University for financial support and to the Department of Geology and Geodesy of Palermo University for sponsorship. To G. Villari, Superintendent of Archaeological and Cultural Heritage of Messina, U. Spigo, responsible for the Archaeological Section of the Messina Superintendence of Archaeological and Cultural Heritage, G. Voza, Superintendent of Archaeological and Cultural Heritage of Siracusa, C. Ciurcina, Director of the "Paolo Orsi" Museum, for scientific and logistic support.

C. Di Patti, G. Mangano, M. Pavia, D. Petruso collaborated in the preparation of the guidebook.

#### References cited

Abate, B., Di Maggio, C., Incandela, A. and Renda, P. (1991). Nuovi dati sulla geologia della penisola di Capo San Vito (Sicilia nord - occidentale). *Memorie Società Geologica Italiana* 47, 15-25.

Abbazzi, L., Bonfiglio, L., Marra, A.C. and Masini, F. (2001). A revision of medium and small sized deer from the Middle and Late Pleistocene of Calabria and Sicily. *Bollettino della Società Paleontologica Italiana* 40 (2), 115-126.

Accordi, B. (1965). Some data on the Pleistocene stratigraphy and related pigmy mammalian faunas of eastern Sicily. *Quaternaria* 6, 415-430.

Accordi, B. and Colacicchi, R. (1962). Excavations in the pygmy elephants cave of Spinagallo (Siracusa). *Geologica Romana* 1, 217-230.

Accordi, B., Campisi B. and Colacicchi, R. (1959). Scoperta di un giacimento pleistocenico a elefanti nani e ghiro gigante nella grotta di Spinagallo (Siracusa). *Atti Accademia Gioenia Scienze Naturali Catania*, S. VI, 12, 167-182.

Agnesi, V., Di Maggio, C. and Macaluso, T. (1995). Deformazioni gravitative profonde e superficiali nella Penisola di Capo San Vito (Sicilia occidentale). *Memorie Società Geologica Italiana* 50, 11-21.

Agnesi, V., Macaluso, T. and Masini, F. (1997). L'ambiente e il clima della Sicilia nell'ultimo milione di anni. *In* "Prima Sicilia. Alle origini della società siciliana" (S. Tusa, Ed.), pp. 31-54. Ediprint, Palermo. Alimen, M.H. (1975). Les isthmes hispano-marocain et siculo-tunisien aux temps acheuléens. *L'Anthropologie* 79, 399-436.

Ambrosetti, P. (1968). The Pleistocene dwarf elephants of Spinagallo (Siracusa, south eastern Sicily). *Geologica Romana* 7, 277-398.

Anca, F. (1860). Note sur deux nouvelles grottes ossifères dècouvertes en Sicile en 1859. *Bulletin de la Socièté Gèologique de France* 17, 684-695.

Antonioli, F., Cremona, G., Puglisi, C., Silenzi, S., Valpreda, E. and Verrubbi, V. (1998a) Valutazione quantitativa di movimenti crostali differenziali quaternari nell'area costiera del promontorio di S. Vito Lo Capo (NW Sicilia). *Atti 79° Congresso Nazionale della Società Geologica Italiana*. Palermo 21-23 settembre 1998, vol. A, 70-73.

Antonioli, F., Puglisi, C., Reitano, G. and Tusa, S. (1998b). Evoluzione geomorfologica pleistocenica del settore costiero di San Vito lo Capo (TP): rapporti tra neotettonica, eustatismo e comunità preistoriche. *Memorie descrittive Carta Geolologica D'Italia* 52, 251-257.

Azzaroli, A. and Guazzone, G. (1979). Terrestrial mammals and land connections in the Mediterranean before and during the Messinian. *Palaeogeography Palaeoclimatology Palaeoecology* 29, 155-167.

Bada, J. L., Belluomini, G., Bonfiglio, L., Branca, M., Burgio, E. and Delitala, L., (1991). Isoleucine epimerization ages of Quaternary Mammals of Sicily. *Il Quaternario* 4 (1a), 5-11.

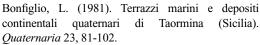
Badgley, C. (1986). Taphonomy of mammalian fossil remains from Siwalik rocks of Pakistan. *Palaeobiology* 12 (2), 119-142.

Badgley, C. and Beherensmeyer, A.K. (1980). Paleoecology of Middle Siwalik sediments and faunas. *Palaeogeography Palaeoclimatology Palaeoecology* 30, 133-155.

Basile, B. and Chilardi, S. (Eds.) (1996). *Le ossa dei Giganti. Lo scavo paleontologico di Contrada Fusco*. Arnaldo Lombardi, Siracusa.

Beherensmeyer, A.K. and Dechant Boaz, D.E. (1980). The recent bones of Amboseli National Park, Kenia, in relation to East African paleoecology. *In* "Fossils in the making" (A.K. Beherensmeyer and A.P. Hill, Eds.), pp. 72-93. University of Chicago Press.

Belluomini, G. and Bada, J.L. (1985). Isoleucine epimerization ages of the dwarf elephants of Sicily. *Geology* 13, 451-452.



Bonfiglio, L. (1987). Nuovi elementi faunistici e stratigrafici del Pleistocene superiore dei Nebrodi (Sicilia nord-orientale). *Rivista Italiana di Paleontologia e Stratigrafia* 93 (1), 145-164.

Bonfiglio, L. (1991). Correlazioni tra depositi a Mammiferi, depositi marini, linee di costa e terrazzi medio e tardopleistocenici nella Sicilia orientale. *Il Quaternario* 4 (1b), 205-214.

Bonfiglio, L. (1992a). Middle and Upper Pleistocene Mammal-bearing deposits in south-eastern Sicily: new stratigraphical records from Coste di Gigia (Syracuse). *Geobios* 14, 189-199.

Bonfiglio, L. (1992b). Campagna di scavo 1987 nel deposito pleistocenico a *Hippopotamus pentlandi* di Acquedolci (Sicilia nord-orientale). *Bollettino della Società Paleontologica Italiana* 30 (3), 157-173.

Bonfiglio, L. (1995). Taphonomy and depositional setting of Pleistocene mammal-bearing deposits from Acquedolci (North-Eastern Sicily). *Geobios, Memoire spècial* 18, 57-68.

Bonfiglio, L. and Berdar, A. (1979). Gli elefanti delle ghiaie pleistoceniche di Messina. *Quaternaria* 21, 139-177.

Bonfiglio, L. and Burgio, E. (1992). Significato paleoambientale e cronologico delle mammalofaune pleistoceniche della Sicilia in relazione all'evoluzione paleogeografica. *Il Quaternario* 5 (2), 223-234.

Bonfiglio, L. and Insacco, G. (1992). Palaeoenvironmental, paleontologic and stratigraphic significance of Vertebrate remains in Pleistocene limnic and alluvial deposits from South Eastern Sicily. *Palaeogeography Palaeoclimatology Palaeoecology* 95, 195-208.

Bonfiglio, L. and Piperno, M. (1996). Early Faunal and Human populations. *In* "Early Societies in Sicily" (R. Leighton, Ed.), pp. 21- 29. University of London, Accordia.

Bonfiglio, L. and Violanti, D. (1984). Prima segnalazione di Tirreniano ed evoluzione pleistocenica del Capo Peloro (Sicilia Nord-Orientale). *Geografia Fisica e Dinamica Quaternaria* 6, 3-15.

Bonfiglio, L., Di Geronimo, S., Insacco, G. and Marra, A.C. (1996). Large mammal remains from late Middle Pleistocene deposits of Sicily: new stratigraphic evidence from the western edge of the Hyblean Plateau (Southeastern Sicily). *Rivista Italiana di Paleontologia e Stratigrafia* 102 (3), 375-384.

Bonfiglio, L., Di Maggio, C., Marra, A.C., Masini, F. and Petruso, D. (2003). Bio-chronology of Pleistocene

vertebrate faunas of Sicily and correlation of vertebrate bearing deposits with marine deposits. *Il Quaternario* 16 (bis), 107-114.

Bonfiglio, L., Di Stefano, G., Insacco, G. and Marra, A. C. (1993). New Pleistocene fissure-filling deposits from the Hyblean Plateau (South Eastern Sicily). *Rivista Italiana di Paleontologia e Stratigrafia* 98 (4), 523-540.

Bonfiglio, L., Insacco, G., Marra, A.C. and Masini, F. (1997). Large and small mammals, amphibians, reptiles from a new fissure filling deposit of the Hyblean Plateau (South Eastern Sicily). *Bollettino della Società Paleontologica Italiana* 35 (1), 97-122.

Bonfiglio, L., Mangano, G. and Marra, A.C. (1999). Late Pleistocene hyaena den from a large cave deposits of Sicily (Italy). *INQUA XV International Congress*, 3-11 August 1999, Durban, South Africa. Book of abstracts, pp. 27-28.

Bonfiglio, L., Mangano, G., Marra, A.C. and Masini, F. (2001). A new late Pleistocene vertebrate faunal complex from Sicily (S. Teodoro Cave, North Eastern Sicily, Italy). *Bollettino della Società Paleontologica Italiana* 40 (2), 149-158.

Bonfiglio, L., Mangano, G., Marra, A.C., Masini, F., Pavia, M. and Petruso, D. (2002). Pleistocene calabrian and sicilian paleobioprovinces. *Geobios, Memoire spècial* 24, 29-39.

Bonfiglio, L., Marra, A.C. and Masini, F. (2000). The contribution of Quaternary vertebrates to the paleoenvironmental and paleoclimatic reconstructions in Sicily. *In* "Climates: Past and Present" (M.B. Hart, Ed.), pp. 169-182. *Geological Society*, Special Publications 181. London.


Broquet, P. and Mascle, G. (1972). Le grands traits stratigrafiques et structuraux de la partie septentrionale des Monts de Trapani (Sicilie occidentale). *C.R.Somm. S.G.F.* 7, pp. 1-381.

Brugal, J. P. (1987). Cas de «nanisme» insulaire chez l'aurochs. *112th Congrès National des Sociétés Savantes*, *Lyon*, 2, pp. 53-66.

Burgio, E. and Cani, M. (1988). Sul ritrovamento di elefanti fossili ad Alcamo (Trapani, Sicilia). *Il Naturalista Siciliano* 12 (3-4), 87-97.

Burgio, E. and Fiore, M. (1997). *Pannonictis arzilla* (De Gregorio 1886) a "Villafranchian" element in the fauna from Monte Pellegrino (Palermo, Sicily). *Il Quaternario* 10, 65-74.

Catalano, R. and D'Argenio, B. (1982). Schema geologico della Sicilia. *In* "Guida alla Geologia della Sicilia occidentale. Guide geologiche regionali" (R. Catalano and B. D'Argenio, Eds.). *Memorie Società Geologica Italiana* Supplemento A, 24, 9-41.



Daams, R. and De Bruijn, H. (1995). A classification of the Gliridae (Rodentia) on the basis of dental morphology. *Hystrix* 6 (1-2), 3-50.

Strutture, Mari, Risorse e Rischi". Guida alle

escursioni, 1, pp. 1-185.

D'Angelo, U., Giorgianni, A., Giunta, G., Nigro, F. and Vernuccio, S. (1997) Osservazioni sulla neotettonica della Penisola di Capo San Vito (Sicilia nordoccidentale). *Il Quaternario* 10 (2), 349-354.

De Gregorio, A. (1886). Intorno a un deposito di roditori e di carnivori sulla vetta di Monte Pellegrino. *Atti Società Toscana Scienze Naturali Pisa* 8, 1, 3-39. De Gregorio, A. (1925). Mammiferi quaternari di Sicilia. *Annales de Geologie et de Paleontologie* 43, 3-18.

Di Grande, A. and Raimondo, W. (1984). Linee di costa plio-pleistoceniche e schema litostratigrafico del Quaternario siracusano. *Geologica Romana* 21, 279-309.

Di Maggio, C. (2000). Morphostructural aspects of the central northern sector of Palermo Mountains (Sicily). *Memorie Società Geologica Italiana* 55, 353-361.

Di Maggio, C., Incandela, A., Masini, F., Petruso, D., Renda, P., Simonelli, C. and Boschian, G. (1999). Oscillazioni eustatiche, biocronologia dei depositi continentali quaternari e neotettonica nella Sicilia Nord-Occidentale (Penisola di San Vito Lo Capo - Trapani). *Il Quaternario* 12 (1), 25-50.

Di Patti, C. and Fiore, M. (1998). Catalogo delle Collezioni di vertebrati fossili di Monte Pellegrino. *La Tipolitografica s.n.c.* 123. Palermo.

Fabbri, P. F. (1993). Nuove determinazioni del sesso e della statura degli individui 1 e 4 del Paleolitico superiore della grotta di S. Tedoro. *Rivista di Scienze Preistoriche* 45, 219-231.

Fabiani, R. (1928). Cenni sulle raccolte di Mammiferi quaternari del Museo Geologico dell'Università di Palermo e sui risultati di nuovi saggi esplorativi. *Bollettino dell' Associazione Mineraria Siciliana* 5, 25-34.

Fabiani, R. and Trevisan, L. (1940). Prove dell'esistenza di uno stile tettonico a falde di ricoprimento nei Monti di Palermo. *Atti Reale Accademia d'Italia, Memorie Classe Scienze fisiche matematiche e naturali* 11, 435 - 448

Galletti, L. and Scaletta, C. (1991). Descrizione di una sequenza del Pleistocene superiore con fauna

continentale a San Ciro-Maredolce (Palermo). *Il Naturalista siciliano* 15 (1-2), 3-10.

Geraads, D. (1995). Roungeurs et insectivores (Mammalia) du Pliocene final de Ahl Oughlam (Casablanca, Maroc). *Geobios* 28 (1), 99-115.

Giunta, G. and Liguori, V. (1972). Geologia dell'estremità nord-occidentale della Sicilia. *Rivista Mineraria Siciliana* 136 - 138, 165 - 226, Palermo.

Graziosi, P. (1947). Gli uomini paleolitici della grotta di S. Teodoro Messina). *Rivista di Scienze Preistoriche* 2 (2-3), 123-224.

Graziosi, P. and Maviglia, C. (1946). La grotta di S. Teodoro (Messina). *Rivista di Scienze Preistoriche* 1 (4), 227-283.

Hugonie, G. (1982). Mouvements tectoniques et variations de la morphogenèse au Quaternaire en Sicile septentrionale. Revue de Gèologie Dynamique et Gèographie Physique 23, 3-14.

Jager, J.J. (1971). Un Cténodactylidé (Mammalia, Rodentia) nouveau, *Irhoudia bohlini* n.g., n.sp., du Pleistocéne inférieur du Maroc. Rapports avec les formes actuelles et fossiles. *Notes Service Gèologie Maroc* 31, 237, 113-140.

Kelling, G. and Stanley, D. J. (1972). Sedimentation in the vicinity of the Strait of Gibraltar. *In* "The Mediterranean Sea. A Natural Sedimentation Laboratori" (D. J. Stanley, Ed.), pp. 489-519. Dowden, Hutchinson & Ross, Stroudsburg,.

Kormos, T. (1931). *Pannonictis pliocaenica* n. g., n. sp., a new giant Mustelid from the late Pliocene of Hungary. *Annales Istitute Regionale Hungarie Geologie* 29, 167-177.

Kotsakis, T. (1977). I resti di Anfibi e Rettili pleistocenici della grotta di Spinagallo (Siracusa, Italia). *Geologica Romana* 16, 211-229.

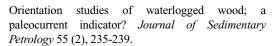
Kotsakis, T. (1979). Sulle mammalofaune quaternarie siciliane. *Bollettino del Servizio Geologico Italiano* 99, 263-276.

Kotsakis, T. (1986). *Crocidura esui* n. sp. (Soricidae, Insectivora) du Pléistocène supérieur de Spinagallo (Sicilia orientale, Italie). *Geologica Romana* 23, 51-64.

Kotsakis, T. and Petronio, C. (1981). I Chirotterri del Pleistocene superiore della grotta di Spinagallo (Siracusa, Sicilia). *Bollettino del Servizio Geologico d'Italia* 101, 49-76.

Lucido, M. (1992). Geomorfologia della piattaforma continentale tra Torre del Pozzillo e Torre Mondello (Sicilia nord-occidentale). *Il Naturalista Siciliano*, 4, 16 (1-2), 91-107.

Macdonald, D.I.M. and Jefferson, T.H. (1985).



Marra, A.C. and Bonfiglio, L. (2002). Taphonomy of hyena dens: an "insular" perspective. *In* "Current Topics on Taphonomy and fossilization" (M. De Renzi et al., Eds.), pp. 143-149. Ajuntament de Valencia, Collecciò Encontres 5, Valencia 2002.

Martini, F. (1997). Il Paleolitico superiore in Sicilia. *In* "Prima Sicilia, alle origini della società siciliana" (S. Tusa Ed.), pp. 111-124. Arti Grafiche siciliane, Palermo.

Masini, F., Bonfiglio, L., Petruso, D., Marra, A.C., Abbazzi, L., Delfino, M., Fanfani, F. and Torre, D. (2002). The role of coastal areas in the Neogene-Quaternary mammal island populations of the central Mediterranean. *Biogeographia* 23, 1-25.

Masini, F. and Sarà, M. (1998). *Asoriculus burgioi* sp. nov. (Soricidae, Mammalia) from the Monte Pellegrino faunal complex (Sicily). *Acta Zoologica Cracoviensia* 41 (1), 111-124.

Mauz, B. and Renda, P. (1991). Evoluzione tettonosedimentaria del bacino plio-pleistocenico di Castellammare del Golfo (Sicilia nord-occidentale). *Memorie Società Geologica Italiana* 47, 167-180.

Mauz, B., Buccheri, G., Zöller, L. and Greco, A. (1997). Middle to Upper Pleistocene morpho-structural evolution of the NW-coast of Sicily: thermoluminescence dating and palaeontological-stratigraphical evaluations of littoral deposits. *Palaeogeography Palaeoclimatology Palaeoecology* 128, 269-285.

Montanari, L. (1965). La geologia di Monte Pellegrino. *Rivista Mineraria Siciliana* 88-89, 91-93.

Oldow, J. S., Channel, J. E. T., Catalano, R. and D'Argenio, B. (1990) Contemporaneous thrusting and large-scale rotations in the western sicilian fold and thrust belt. *Tectonics* 9 (IV), 661-681.

Pavia, M. (1999). The Middle-Pleistocene Avifauna of Spinagallo Cave (Sicily, Italy): Preliminary Report. Smithsonian Contributions to Paleobiology 89, 125-127

Pavia, M. (2001). Middle Pleistocene fossil avifauna from the *Elephas mnaidriensis* Faunal Complex of Sicily (Italy): preliminary results. *The World of Elephants, 1st International Congress (Rome, October 16th-20th, 2001)*, Abstract book, pp. 497-501.

Pavia, M. and Mourer-Chauviré, C. (2002). An overview on the genus *Athene* in the Pleistocene Mediterranean Islands with the description of *Athene trinacriae* n. sp. (Aves, Strigiformes). *In* "Proceedings of the 5<sup>th</sup> Symposium of the Society of Avian Paleontology and Evolution" (Zhou and Zhang, Eds.),

pp. 13-27. Beijing Science Press.

Pavia, M. (in press). A new large Barn Owl (Aves, Strigiformes, Tytonidae) from the Middle Pleistocene of Sicily, Italy, and its taphonomical significance. *Geobios*.

Petronio, C. (1970). I roditori pleistocenici della Grotta di Spinagallo (Siracusa). *Geologica Romana* 9, 149-194.

Rhodes, E.J. (1996). ESR dating of tooth enamel. *In* "Le ossa dei Giganti. Lo scavo paleontologico di Contrada Fusco", pp. 39-44 (B. Basile and S. Chilardi, Eds.). Arnaldo Lombardi, Siracusa.

Ruggieri, G., Unti, A., Unti, M. and Moroni, A. (1975). La calcarenite di Marsala (Pleistocene inferiore) e i terreni contermini. *Bollettino della Società Geologica Italiana* 94, 1623-1627.

Rzebik-Kowalska, B. (1988). Soricidae (Mammalia, Insectivora) from the Plio-Pleistocene and Middle Quaternary of Morocco and Algeria. *Folia Quaternaria* 57, 51-90.

Scinà, D. (1831). Rapporto sulle ossa fossili di Mardolce e degli altri contorni di Palermo. *Dalla Reale Tipografia di Guerra, Palermo*.

Thaler, L. (1972). Les rongeurs (Rodentia et Lagomorpha) du Monte Pellegrino et la question des anciens isthmes de la Sicilie. *Comptes rendus de l'Académie des Sciences* 274, 188-190.

Ulzega, A. (1989). San Vito lo Capo - Piana di Sopra - Macari. *In* "Guida alle escursioni del Gruppo Nazionale Geografia Fisica e Geomorfologia del C.N.R", pp. 18-23. Trapani, 30 Giugno 1989.

Vaufrey, R. (1929). Les éléphants nains des iles mediterranèennes et la question des isthmes pléistocènes. *Archives de l'Institut de Paléontologie Humaine* 6, 1-220.

Vigliardi, A. (1968). L'industria litica della grotta di S. Teodoro, in provincia di Messina. *Rivista di Scienze Preistoriche* 23, 33-144.

Woorhies, M.R. (1969). Taphonomy and population dinamics of the Early Pliocene vertebrate fauna, Knox County, Nebraska. *University of Wyoming Contribution to Geology* 1.

Yll, R., Carrión, J.S., Marra, A.C. and Bonfiglio, L. (in press). Pollen in late Pleistocene Hyena coprolites from San Teodoro Cave (Sicily, Italy). *In* "Palynomorphs in Dung" (K.D. Owen, Ed.). *Palaeogeography Palaeoclimatology Palaeoecology, Special volume*. Elsevier.

Zammit Maempel, G. and De Bruijn, H. (1982). The Plio-Pleistocene Gliridae from the Mediterranean Islands reconsidered. *Proceedings, Koninklijke Nedrlandse Akademie van Wetenschappen* 85, 113-128

Edited by APAT