# 3. BIODIVERSITY AND NATURAL, AGRICULTURAL AND FOREST AREAS

### 3.1 The state of natural and semi-natural environments in Italy

Italy is one of Europe's richest countries, in terms of biodiversity, Italy is one of essentially on account of its favourable geographic position, as well as its extensive geo-morphological, microclimatic and vegetative variety, plus the additional influence of factors of history and culture. Italy possesses fully one half of all the vegetal species currently found in European vegetal European territory, together with a third of the animal species.

Europe's richest countries in terms of biodiversity, possessing half of the species and a third of the animal species.

According to recent figures (GIS Nature, Ministry of the Environment, Land and Sea, 2005), the number of species of Italian fauna are estimated at more than 57,000, of which 1,265 belong to the subphylum of the Vertebrates, meaning Agnates (5), Fishes (568), Europe in terms of the Amphibians (37), Reptiles (55), Birds (473) and Mammals (127). number of endemic Roughly 55,000 species are Invertebrates, the majority falling under vertebrate species. the Insect class. Italy also holds third place among European countries in terms of the number of endemic Vertebrate species belonging to the classes of Amphibians, Reptiles, Birds and Mammals.

There are more than 57,000 animal species in Italy. Italy ranks third in

According to the most recent publications<sup>1</sup>, Italy's vascular flora There are more than includes 6,711 species, divided into 196 families and 1,267 genera, and 6,700 species of with a contingent of endemic species that account for 15.6% of the total flora. The great number of flora are found in the regions with the consists of endemic most extensive environmental variations and the largest territories, species. such as Piedmont (3,304 species), Tuscany (3,249), Venetia (3,111), Friuli Venetia Julia (3,094), Latium (3,041) and Abruzzo (2,989). Looking at the flora species that are most rare, and found in small areas, the regions that possess the greatest number of endemic species and exclusive species, meaning those found in that region alone, are Sicily (322 endemic species and 344 exclusive ones) and Sardinia (256 endemic species and 277 exclusive ones).

higher plants in Italy, and 15.6% of the flora

Italy also possesses an especially rich stock of forests, whose quantity, The national depending on the type of specifications adopted for the statistics, can forestation index is be estimated at approximately 6,860,000 hectares (ISTAT, 2005) and 8,760,000 hectares (CFS-INFC, 2005), in addition to which there are 1,710,000 hectares of sparse or low forest formations, as well as bushes and shrubs (CFS-INFC, 2005). Taking the most restrictive approach, the national forest area index is equal to 22.8%, with the figure increasing in a gradual but constant manner, based on a trend tied to forestation activities and, in recent years, and to an even greater extent, to natural forest expansion in marginal farming areas in hilly and mountainous zones (Figure 3.1).

22,8%, and it is constantly growing.

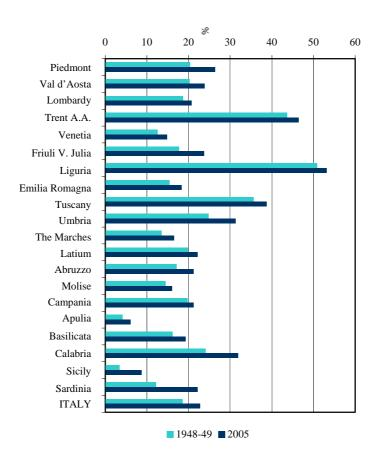
A negative factor offsetting this expansion is the occurrence of forest In the first eight fires, regarding which an especially critical period was recorded in the months of 2007, a mid 80's, followed by years in which the level of such fires remained resurgence of forest high, on the whole, though there was a gradual mitigation until 2006. Unfortunately, a new rise in the incidence of forest fires was recorded

fires was recorded.

117

<sup>&</sup>lt;sup>1</sup> An annotated checklist of the Italian vascular flora, Conti et al., 2005

during the first eight months of 2007, with 7,000 events affecting more than 110,000 hectares, of which approximately 54,000 hectares are part of the forest area in a strict sense (CFS, 2007).



Italy has an especially rich stock of forests, and its forest area index is constantly on the rise, thanks to activities of reforestation and the natural expansion of forests. Running counter to this trend, however, are forest fires, which registered a resurgence in the first eight months of 2007, after having gradually declined through 2006.

Figure 3.1: Regional forest area index<sup>2</sup>

In addition to natural and semi-natural environments in the strict sense In cities with more of the terms, Italy also possesses urban vegetation that constitutes an than 150,000 important component of its natural assets. Green areas within cities serve a variety of functions: in addition to improving appearances and setting by an average of the stage for recreational activities, they also mitigate pollution in the 2.1% between 2000 different environmental matrices (air, water, soil), in addition to and 2005. improving the micro-climate and contributing to the preservation and enrichment of biodiversity. In 24 cities that are provincial seats, and that have populations of more than 150,000 inhabitants, the quantity of urban greenery showed a positive trend between 2000 and 2005, in terms of both percentage of municipal surface area and per capita availability (ISTAT, 2007). In the 24 cities in question, an average increase of 2.1% was observed in the percentage of greenery as a ratio of the municipal surface area, with especially high growth recorded in the cities of Turin, Naples and Cagliari. Per capita availability also rose, by an average of

inhabitants, urban greenery increased

<sup>&</sup>lt;sup>2</sup> Source: APAT analysis of ISTAT data

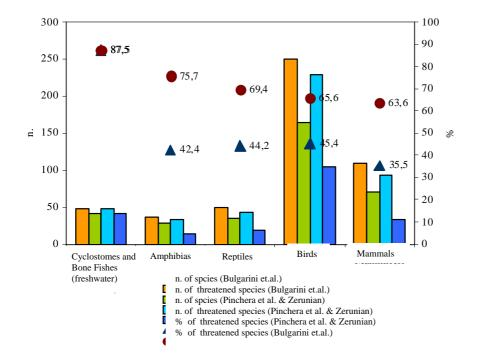
6.4 m<sup>2</sup>/inhabitant, especially in the cities of Naples, Palermo and Cagliari.

This wealth of biodiversity, however, is seriously threatened, with the The percentage of risk of it being lost forever. The outlook in terms of threats to animal species within the national territory has been illustrated by a number of different authors in specific Red Lists, especially with regard to autochthonous Vertebrate species. In evaluating the different categories from 47.5% to and levels of threats, the authors make reference to the IUCN 68.4%. categories<sup>3</sup>. An analysis shows that the percentage of Vertebrate species at risk fluctuates, depending on which author is consulted, from 47.5 % to 68.4% (Figure 3.2). In the specific cases of Cyclostomes and Fishes in inland waters, more than 40% of the threatened species were found to be in an especially critical condition (the IUCN categories of CR – critically endangered and EN – endangered), while, with regard to Birds and Mammals, respective percentages of 23% and 15% of the threatened species were in serious danger of extinction. A further analysis, carried out on endemic and sub-endemic species, confirmed the overview just formulated. A third of the threatened Fishes species, and a sixth of the Reptiles species at risk, are endemic. But the most critical situation is that of the Amphibians, which show the highest percentage of all for endemic species in danger, at more than 66%. As of today, for obvious reasons, there exists no similar evaluation for the levels of threat faced by Invertebrates. Nevertheless, considering the elevated number of species, plus the fact that the percentage of endemic species is higher than in the case of Vertebrates, being equal to more than 10% of the total, as well as the elevated niche specialisation and the limited areas of distribution of many species, it can reasonably be assumed that, when faced with the same conditions as the Vertebrates, in terms of threats, the level of danger for the Invertebrates, and thus the threat of extinction, will prove decidedly higher.

Vertebrate species at risk fluctuates, depending on which author is consulted,

<sup>&</sup>lt;sup>3</sup> The World Conservation Union, 1994

<sup>&</sup>lt;sup>4</sup> Libro rosso degli Animali d'Italia, Bulgarini et al., 1998; Application to the terrestrial Vertebrates of Italy of a system proposed by IUCN for a new classification of national Red List categories, Pinchera et al., 1997; Condannati all'estinzione? Biodiversità, biologia, minacce e strategie di conservazione dei Pesci d'acqua dolce indigeni in Italia, Zerunian, 2002



The percentage of Vertebrate species at risk fluctuates, depending on the author consulted, from 47.5 % to 68.4%. The situation is especially critical for freshwater Fishes, Amphibians and Reptiles.

Figure 3.2: Vertebrate species found in Italy and placed on Red Lists<sup>5</sup>

The statistics on the threat faced by vegetal species in Italy are also taken from Red Lists published by specialists. In 1992 the number held to be in risk of extinction was 4586, a figure that rose to 1,011 in 1997, lower plants. with publication of the Regional Red Lists on Plants in Italy, to which the IUCN categories of threat (version 2.3) were applied. This list was subsequently reviewed and combined with the Atlas of Species at Risk of Extinction<sup>8</sup>, resulting in the identification of 1,020 specie, whose precise distribution is also indicated. At present, therefore, 15.2% of Italy's vascular flora are threatened with extinction, a situation that proves even more acute for lower plants, approximately 40% of which, out of all the known species, were found to be in danger (Figure 3.3).

15% of the higher plants are at risk and 40% of the

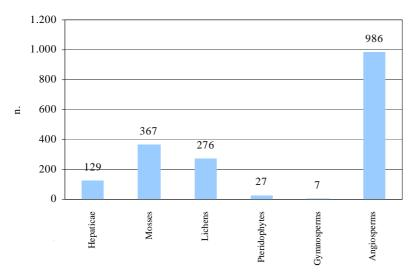
<sup>&</sup>lt;sup>5</sup> Source: APAT analysis of data taken from:

Zerunian S., 2002, Condannati all'estinzione? Biodiversità, biologia, minacce e strategie di conservazione dei Pesci d'acqua dolce indigeni in Italia; Bulgarini F., Calvario E., Fraticelli F., Petretti F., Sarrocco S., (Editors), 1998, Libro rosso degli Animali d'Italia; Pinchera F., L. Boitani & F. Corsi, 1997, Application to the terrestrial Vertebrates of Italy of a system proposed by IUCN for a new classification of national Red List categories. Biodiversity and Conservation 6, 959-978

<sup>&</sup>lt;sup>6</sup> Libro Rosso delle Piante d'Italia, Conti et al., 1992

<sup>&</sup>lt;sup>7</sup> Conti et al., 1997

<sup>&</sup>lt;sup>8</sup> Scoppola and Spampinato, 2005



15% of the vascular flora in Italy are threatened with extinction, while the situation is even more critical for the lower plants, with approximately 40% of all known species found to be in danger. In detail, the Italian vegetal units at risk include 772 species of Hepaticae, Mosses and Lichens, plus 1,020 vascular

Figure 3.3: Threatened vegetal species in Italy, distributed by system groups plants.  $(2005)^9$ 

It should be noted that current knowledge of Italian vegetal units at risk is far from complete, both because the species need to be examined anew using the most recent IUCN criteria and because the lists could be supplemented and revised following the resolution of taxonomic problems that remain suspended, the control of reports from stations requiring corroboration and surveys carried out on territories for which information is lacking.

Closely connected with the state of preservation of the different species Based on the Habitat is the state of preservation of habitats. As we shall see further on, in Directive, over 50% applying the "Habitat Directory" (92/43/EEC), which constitutes one of habitats to be the most important regulatory instruments for preserving habitats and protected are found biodiversity, Italy plays a role of noteworthy importance. In fact, the in Italy. country's geographic characteristics place it within three different biogeographic zones (Alpine, Continental and Mediterranean), while, according to the Directive, 50% of the habitats to be protected are found in Italy. Of these, 33 habitats - 15 of them given top priority - are found only in Italy within their bio-geographic region of reference<sup>10</sup>. As a rule, the habitats at risk in Italy are uniformly distributed throughout the national territory, with this being true for the quantities of the different types of habitats as well<sup>11</sup>. Worthy of separate mention are the marine habitats protected under the Directive: though 8 out of the 9 habitats indicated are found in Italy, the only marine habitat, in the strict sense of the term, is that of the Prairie of Posidonia, regarding which, for that matter, the European Commission holds that the 2000 Nature Network is

of the European

121

<sup>&</sup>lt;sup>9</sup> Sources: Conti, Manzi, Pedrotti, 1992 - Libro Rosso delle Piante d'Italia. Ministry of the Environment, WWF Italy. Conti, Manzi, Pedrotti, 1997 - Liste Rosse Regionali delle Piante d'Italia. WWF Italy, Italian Botanical Society, University of Camerino. Scoppola, Spampinato, 2005 - Atlante delle specie a rischio di estinzione (CD-ROM). Ministry of the Environment, D.P.N., Italian Botanical Society, University of the Tuscia, the La Sapienza University

<sup>&</sup>lt;sup>10</sup> Reference list of habitat type, EU Commission and EEA, 2001

<sup>&</sup>lt;sup>11</sup> Libro rosso degli Habitat d'Italia, WWF, 2005

not complete, meaning that the regulatory instrument for evaluating and preserving the biodiversity of this environment is rendered insufficient.

In addition to natural environments, agricultural areas also play an Almost 44% of the important role. In addition to supporting the production of food and fibres, they are closely tied to the environment, giving rise to extremely complex relations, at times in contradiction the one with the other. In demonstration of the importance of agriculture with regard to natural 21% of the UAA resources, it should be remembered that almost 44% of the national (Utilised territory is earmarked for agriculture (ISTAT, 2003), and that a portion of this area, the equivalent of approximately 21% of the UAA (Utilised presents Agricultural Area) (EEA, 2004), presents characteristics of noteworthy noteworthy naturalistic value, in terms of genetic and species biodiversity, as well naturalistic value. as that of the landscape, serving as zones of connection with natural spaces. Italy, together with Spain, Greece, northern Great Britain and Scandinavia, preserves an elevated percentage of agricultural areas of significant natural worth, such as Alpine meadows and pastures.

national territory is devoted to agricultural activity, and approximately Agricultural Area) characteristics of

Over the last ten years, running parallel to the stagnation in Between 1990 and demographic growth and in the demand for agricultural products, as well as to the exodus from rural areas and the rise in productivity per unit of surface area, Italy has registered a noteworthy decrease in the frequently number of farming enterprises and in the UAA. This last measure fell corresponded to the by 2.3 million hectares between 1990 and 2005, meaning a loss of operational more than 15% (ISTAT). It is important to note, however, that this decrease has been accompanied by a gradual rise in the UAA of the average enterprise, which went from 6.1 hectares in 2000 to a figure of 7.4 hectares in 2005, making for an increase of 21.2%. The reduction vegetative renewal in the overall UAA frequently corresponds to an operational abandonment of farmlands, which can then undergo processes of renewed colonisation on the part of tree, bush and herbal vegetation processes of soil (re-vegetation), though they can also be subject to processes of soil deterioration, erosion and desertification. The process of vegetative renewal can be sharply limited by a loss of natural qualities caused by agricultural activities, with the extent of the loss depending of the characteristics of the agricultural activities and their duration. The fertility of the soil in abandoned farmland always proves to be impoverished, while the composition of the original seed bank of the soil is totally compromised. These factors, together with the situations of deterioration and fragmentation typical of the agricultural areas of industrialised countries, block or slow the natural dynamics of vegetative succession.

2005 the UAA fell by 2.3 million hectares, a decrease that abandonment of agricultural soil, following which processes of were possible, though also

# 3.2 The main causes of threats to biodiversity in Italy

The main threats to the natural heritage are tied to the impact of human activities and to the growing demand for natural resources and ecosystem services. In Western and Central Europe, and throughout the

The primary threats to biodiversity are human activities and the growing

demand for natural resources and ecosystem services.

Mediterranean basin, the presence of man from ancient times has led to alterations in the natural ecosystems and habitats, which today, in the majority of cases, appear fragmented and subject to various types of disturbances. Five main causes for the loss of biodiversity are particularly worthy of note<sup>12</sup>: fragmentation, deterioration and destruction of habitats, the introduction of exotic species and the excessive exploitation of resources and species. This last factor is traceable, first and foremost, to a lack of adequate regulation for governing, according to ecological criteria, the procurement of supplies of resources, plus, as a secondary consideration, the collection and sale of wild species. These threats lead to a reduction in biodiversity, as a result of the deterioration and impoverishment of ecosystems, together with the local extinction of many species, primarily the most sensitive, the endemic species, the rare ones and those that prove most vulnerable. At times there is a turnover involving different types of species, with the often irreversible disappearance of many species typical of a natural habitat being accompanied by the entry of species that are exotic, competitive, generalist, ruderal or connected to human phenomena.

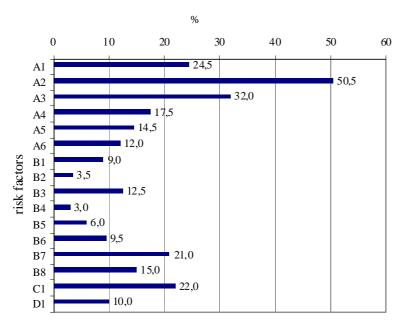
With respect to Vertebrate animal species, Figure 3.4 shows the overall outlook for the various factors of risk and their relative incidence on the state of preservation, determined on the basis of the Red Lists published to date on the different categories of threats by the IUCN. Generally speaking, the analysis shows that the most frequent threat (50.5% of the species at risk) of all the indirect influences of human origin consists of the transformation and modification of natural habitats (A2), while poaching and illegal fishing (B7) constitute the predominant threat among direct influences of human origin.<sup>13</sup>

The transformation and modification of natural habitats constitutes a threat for 50.5% of the Vertebrate animal species.

\_

<sup>&</sup>lt;sup>12</sup> Conservazione della natura, Primack and Carotenuto, 2007

<sup>&</sup>lt;sup>13</sup> Libro rosso degli Animali d'Italia, Bulgarini et al., 1998; Application to the terrestrial Vertebrates of Italy of a system proposed by IUCN for a new classification of national Red List categories, Pinchera et al., 1997; Condannati all'estinzione? Biodiversità, biologia, minacce e strategie di conservazione dei Pesci d'acqua dolce indigeni in Italia, Zerunian, 2002



#### Legend:

Indirect influences of human origin:

A1 Reclamation of wetlands

A2 Modifications and transformations of habitats (construction, buildings, roads, ports, lining of riverbanks with concrete, variations in climate tied to influences of human origin, barriers blocking water ways, intakes of water supplies, modifications of flow)

A3 Use of pesticides and water pollution

A4 Fires and cutting of forests

A5 Changes in farming, livestock and fishing activities

A6 Leisure time activities (tourism, bathing, excursions, nautical sports, sport fishing, photographic hunting, mountaineering or free climbing)

Direct influences of human origin:

B1 Hunting

B2 Suppression of pests

B3 Harvesting of eggs, chicks, larva and

adults for the purpose of sale or collecting

B4 Vandalism

B5 Genetic pollution

B6 Excessive fishing

B7 Poaching and illegal fishing

38 Competition of predatory behaviour on

the part of outside species and/or populations

C1 Natural causes

D1 Unknown causes

The figure refers only to threatened species for which confirmed chorological information is available.

*In Italy the primary* threats to biodiversity are human activities and the growing demand for natural resources. Of all the indirect influences of human origin, the most frequent types of threats (50.5% of the species at risk) involve the transformation or modification of natural habitats (A2), while poaching and illegal fishing (B7) constitute the primary type of threat among the direct influences of human origin.

Figure 3.4: Incidence of the risk factors for Vertebrates out of the total species threatened<sup>14</sup>

Moving on to a more detailed analysis of the causes of impact, mention can be made of those tied to hunting, an activity that, it should be noted, can be practiced in more than 83% of the national territory (ISTAT, 2005 and the Ministry of the Environment, Land and Sea, 2003). Pressure from hunting is not uniformly distributed throughout the country: in certain regions, such as Liguria, Tuscany and Umbria, the level is definitely higher than in others. The greatest levels of pressure are to be found both in large-size regions (Tuscany, Lombardy,

Worth mentioning among the causes of impact are those tied to hunting, which can be practiced in more than 83% of the national territory, though hunting

<sup>&</sup>lt;sup>14</sup> Sources: APAT analysis of data taken from: Zerunian S., 2002, Condannati all'estinzione? Biodiversità, biologia, minacce e strategie di conservazione dei Pesci d'acqua dolce indigeni in Italia; Bulgarini F., Calvario E., Fraticelli F., Petretti F., Sarrocco S., (Editors), 1998, Libro rosso degli Animali d'Italia. Pinchera F., L. Boitani & F. Corsi, 1997, Application to the terrestrial vertebrates of Italy of a system proposed by IUCN for a new classification of national Red List categories. Biodiversity and Conservation 6, 959-978

Campania) and in those of limited extension (Liguria, Umbria and the Marches). Assuming that the number of hunters constitutes the primary factor of hunting pressure within a given territory, a decrease in this pressure was observed between 2000 and 2005, due to a drop of 1.2 percent in the number of hunters on the national level. This result was the final outcome of varying trends in different regions of Italy, with the region of Trent Alto Adige seeing the number of its hunters more than double, and the Calabria region registering an increase of 28.7% in the number of hunters in its territory, while other regions experienced decreases, such as the 22.1 percent drop in Umbria.

As shown by Figure 3.4, one threat connected with hunting, though it occurs through different modes and has different impacts, is poaching, meaning the voluntary or accidental killing of a species not authorised to be hunted under Law no. 157 of 1992. The connection of poaching to hunting is documented beyond any reasonable doubt by the peak in statistics for animals treated at wildlife recovery centres during the hunting season. What is more, poaching activities intensify during the migratory season, especially in Springtime, in valleys and coastal area and on the smaller islands.

As far as fishing is concerned, it has a major impact on the marine environment. Italy accounts for approximately 5% of the total European catch, though, together with the other countries of the Union, it takes part in the efforts to limit the impact of fishing pursued for some time now by the EU and forcefully confirmed in the new Common Fisheries Policy (CFP), which went into effect on 1 January 2003. During the period 2000-2006, the Italian fishing sector was indeed characterised by a noteworthy scaling down of the fishing fleet, with fishing capacity reduced in terms of both overall engine power and tonnage (Ministry of Agricultural, Food and Forestry Policies-IREPA, 2006), a development accompanied by a general modernisation of the sector (Fishing Operating Program, Ministry of Agricultural, Food and Forestry Policies, 2007). As a rule, the Italian fishing fleet consists of modest and medium-size vessels, with non-industrial-scale fishing in many regions accounting for 80% of the entire fleet (Ministry of Agricultural, Food and Forestry Policies -IREPA, 2006). Naturally, the stations differ throughout the national territory, with the greatest number of vessels registered in the year 2006 found in Sicily (3,330), followed by Apulia, Sardinia and Campania (1,200-1,800). Campania, Latium and Apulia, on the other hand, are the regions whose average number of fishing days is higher than the national average. The most frequently used fishing systems are trawling and small-scale coastal fishing, confirming the general tendency of the Mediterranean to favour non-industrial modes of fishing. In the case of small-scale coastal fishing, it is common for different systems to be used in different periods of the year. Despite the generally small size of the vessels and the limitation of fishing efforts achieved in Italy in recent years, the fact that 99% of the vessels (84% of the overall tonnage and more than 92% of the engine power) operate in the coastal zone subjects that area, where a large portion of the resources of the entire marine system is located, to the greatest pressure.

pressure differs from one region to the next.

Fishing is an important factor of impact in marine environments. Italy accounts for approximately 5% of the total European catch, but, as do the other countries of the Union, it takes part in efforts pursued by the EU for some time now to limit fishing.

The procurement of supplies of wood and non-wood materials (cork, pine seeds with shells, strawberries, raspberries, blackberries, chestnuts, mushrooms and acorns) constitutes a factor of pressure specific to forest ecosystems. It should be noted, however, that the expansion of forest area mentioned earlier has corresponded, in recent years, to a reduction in the rate of procurement (the ratio between the supplies of wood materials taken and the forest area), with the trend reversing between the year 2000 (when a level of 1.7 m<sup>3</sup>/ha was reached) and 2005 (when the amount of supplies procured was 1.2 m<sup>3</sup>/ha). This reduction was especially pronounced for roundwood (-40% compared to 2000 -ISTAT, 2006) and, though to a lesser extent, for wood used as fuel, which still accounts for more than 60% of overall wood production. Another noteworthy factor is the decrease of the average surface area of forest cuttings. In 2005, non-wood forest products showed a decrease compared to 2000 (ISTAT, 2006), probably on account of processes of urbanisation and the loss of local traditions. As a rule, these trends can be interpreted as a lessening of pressure on forest ecosystems, though consideration should also be given to the fact that a renewal of production activities, if properly managed, can end the state of abandonment of forests and improve the manner in which they are managed, with positive fallout in terms of conservation as well.

There has been a reduction in recent years in the rate of procurement of wood supplies, which registered 1.2 m³/ha in 2005, while, at the same time, the average surface area of cuttings decreased.

The introduction of potentially invasive alien species constitutes another threat to biodiversity. The presence of exotic species in nature can essentially be traced to three modes of introduction: intentional or voluntary (through raising, cultivation, as a hobby etc.), secondary (*taxa* originally introduced in areas outside Italy's borders, only to enter our country, at a later point in time, on their own) and accidental (through the transport of cargo, the bilge water in ships, fouling etc.).

The introduction of potentially invasive alien species constitutes another threat to biodiversity.

Based on the data currently available on terrestrial fauna, and especially Nematodes, Gastropod Molluscs, Arthropods and Vertebrates, it is estimated that there are currently 450 alien or non-indigenous species present in Italy, having been introduced intentionally or accidentally, with the majority belonging to the Insect classes. Of the phytophage Insects of interest to agrarian and forestry activities, at least 115 species have been introduced through trade, and roughly 80% have become acclimated. There are fewer alien terrestrial species among the Vertebrates (36 species), but they have an equally significant impact on the autochthonous biocenosis, often with noteworthy economic consequences as well, as in the case of the nutria. In inland Italian waters, at least 29 species of fish have been introduced, with no fewer than 12 becoming acclimated 15. As far as the marine environment is concerned, at least 79 alien species of Invertebrates and 18 alien species of Fishes have been reported in Italian territorial waters, favoured in

As regards terrestrial fauna, it has been estimated that there are at least 450 alien or non-indigenous species in Italy, introduced intentionally or accidentally, with the largest portion belonging to the Insect classes.

\_

<sup>&</sup>lt;sup>15</sup> Condannati all'estinzione? Biodiversità, biologia, minacce e strategie di conservazione dei Pesci d'acqua dolce indigeni in Italia, Zerunian, 2002

part by climate changes which, with the warming of the waters, can facilitate the naturalisation of outside Fish species with an elevated affinity for the warm waters of the Mediterranean Basin. At least 20 species of Molluscs living along Italian coasts are external, with some being cultivated in lagoon environments on account of their excellent commercial value (*Tapes philippinarum*).

As far as flora are concerned, the increasingly massive entry of exotic vegetal species from distant countries, often due to human activities, is causing "floral pollution". A recent census in Italy recorded 782 naturalised exotic species<sup>16</sup> that manage to survive and successfully reproduce, to the point where they currently account for 10.4% of our flora (Figure 3.5). This process, still studied and known only in part, is taking on sizeable proportions in Italy, considering that roughly 30 years ago 527 exotic species that had managed to become a stable part of Italian flora were registered<sup>17</sup>. At the same time, however, the Mediterranean vegetal communities have shown themselves to be more resistant to invasions of external species than those of Central Europe or the New World, and especially the communities of Australia, New Zealand and the Oceania islands. In our country, the great majority of exotic vegetal species remain confined in agricultural areas and in environments attuned to human activity (along transportation routes, in population centres, in industrial areas etc.), while it is rare that they pose serious threats to the diversity of natural habitats. Only a small number of external species (such as Robinia pseudoacacia, Prunus serotina) manage to spread in natural environments, showing a preference for invading lowlands, wetlands and coastal habitats.

A recent census in Italy recorded 782 naturalised exotic vegetal species that managed to survive and reproduce themselves with success; for the most part, however, these species remain confined to agricultural environments and those heavily influenced by man, only rarely posing serious threats to natural habitats.

\_

<sup>&</sup>lt;sup>16</sup> An Annotated Checklist of the Italian Vascular Flora, Conti et al., 2005

<sup>&</sup>lt;sup>17</sup> Flora esotica d'Italia, Viegi et al., 1974

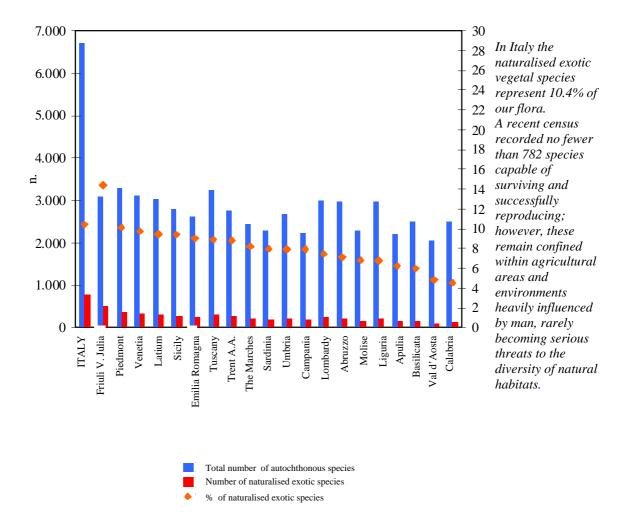


Figure 3.5: Autochthonous and naturalised exotic vascular plants (2005)<sup>18</sup>

Mention should be made of the indirect effects of actions of human origin, and especially those traceable to climate changes, already referred to and noted in numerous studies and reports. The climate changes underway interfere with the physiology of the species (for example, photosynthesis, respiration, the growth of plants, efficient use of water, composition of tissues, metabolism and decomposition), as well as their phenology (events in the life cycle that occur in advance or after a delay) and distribution (as in the case of shifting towards the poles and higher altitudes), and thus their adaptation in situ. All these factors can result in modifications in the interactions between species (in terms of competition, predatory actions, infection from parasites, mutualism etc.), causing a further shifting in distribution and ultimately, in certain cases, arriving at extinction. In the final analysis, there can be modifications in the structures and compositions of communities, with a gradual impoverishment of certain communities and a related increase in opportunistic species.

Climate changes underway interfere with the physiology, phenology and distribution of species.

<sup>&</sup>lt;sup>18</sup> Source: APAT analysis of data taken from Conti, Abbate, Alessandrini, Blasi, 2005 - *An Annotated Checklist of the Italian Vascular Flora*. Ministry of the Environment, D.P.N.; Department of Vegetal Biology, University of Rome, "La Sapienza" Campus

Infrastructure works are also a major cause of loss of biodiversity, when they result in the fragmentation, alteration and destruction of habitats, in addition to rendering terrain impermeable and causing acoustical disturbances and damage to fauna, as in the case of roadway and railway infrastructures etc..

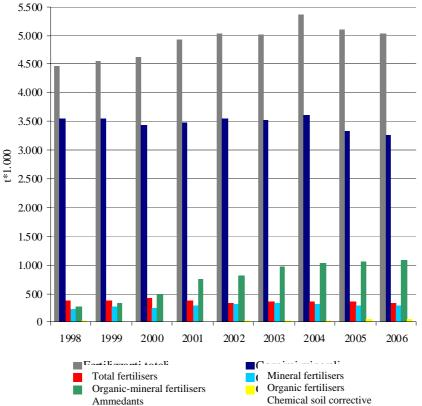
Infrastructures works are another cause of loss of biodiversity.

There is controversy over the role of activities tied to agriculture as causes of impact on the natural heritage. On the one hand, agricultural surface areas are subject to the negative impacts of other activities and other spheres of production, given that they frequently are affected by urbanisation, illicit dumping of waste and industrial pollution. At the same time, agricultural activities themselves are frequently identified as one of the main causes of water pollution, loss of stability of terrains and soil pollution, as well as of increases in the greenhouse effect, loss of biodiversity and simplification of the landscape.

Agricultural surface areas are subject to the negative impact of other economic activities, while, at the same time, they can cause pollution and loss of biodiversity.

In Italy, the available data and information show that the single largest environmental impacts directly traceable to agriculture are tied to the use of fertilisers and plant care products. The resulting pollution and deterioration of the soil, as well as surface and underground waters, can have repercussions on human health and on flora and fauna, plus the ecosystems to which they belong. On the subject of fertilisers, it should be noted that the quantity placed on the market in Italy, after a slow but continuous decrease that began in the 70's, returned to an upward trend in the period 1998-2006 (Figure 3.6), registering growth of more than 12% (ISTAT, 2007). The national figure for the year 2006 moved above the 5 million ton mark, with more than 3 million tons consisting of mineral fertiliser, of which the most widely used type are those based on nitrogen.

During the years 1998-2006, there was an increase of more than 12% in the quantity of fertilisers placed on the market.



The most noteworthy environmental impacts traceable to agriculture are tied to the use of fertilisers.

In Italy, following a slow but continuous decrease in the quantities of fertilisers placed on the market, a trend that began in the 70's, growth resumed in the period 1998-2006, with an increase of more than 12%.

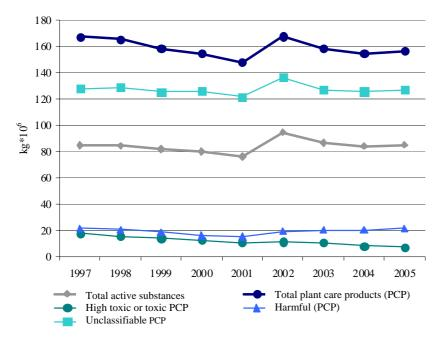
Figure 3.6: Fertingers assurbance by type (1996-2000)

As far as plant care products are concerned, the quantities placed on the market in the period 1997-2005 shrank by 6.4% (Figure 3.7). In 2005 more than 156,000 tons were sold (for an increase of approximately 2,000 tons over 2004), with 81.4% of the total consisting of "unclassifiable" products. The remaining 18.6% include those products classified high toxic, toxic and harmful, which, being the most dangerous from a toxicological, eco-toxicological and chemical-physical point of view, are subject to special restrictions in terms of their sale and preservation. Compared to 2004, there was a noteworthy decrease in the level of very toxic and toxic products (approximately 1,000 tons less) and an increase in harmful products (approximately 1200 tons), whose impact on human health and the environment is naturally lower. Of note is the gradual increase in the distribution of organic fertilisers and biological products for defending crops, as alternatives to products made through chemical synthesis.

The quantities of plant care products placed on the market during the period 1997-2005 shrank by 6.4%.

\_

<sup>&</sup>lt;sup>19</sup> Source: ISTAT



The main environmental impacts traceable to agriculture are tied to the use of plant care products. In the period 1997-2005, the sale of plant care products registered a decrease of 6.4%. In 2005, however, more than 156,000 tons were sold (an increase of approximately 2,000 tons over 2004).

Figure 3.7: Total active substances, total plant care products and products divided by type (1997-2005)<sup>20</sup>

The agricultural areas of noteworthy naturalistic value referred to earlier on can be threatened by two contrasting situations: either the intensification of farming or the abandonment of extensive cultivation. Intensification occurs when the natural and economic conditions make it possible to increase the productivity and efficiency of agricultural activities. The abandonment of agricultural zones, on the other hand, is most frequent in regions with large surface areas of extensive agriculture, where productivity is fairly low and income reduced, with the difficult working conditions and the shortage of services making agriculture relatively unattractive, especially for the new generations of farmers<sup>21</sup>.

Agricultural areas of noteworthy naturalistic value can be threatened by two contrasting scenarios: the intensification or the abandonment of extensive farming.

## 3.3 The main initiatives for protection

As already noted, the preservation of biodiversity often conflicts with the needs of man. Efforts to reconcile its defence as best as possible with the demands of society frequently result in agreements and legislative instruments, key elements that prove indispensable when it comes to combining the need for conservation with economic, social and cultural concerns, as well as those of local populations. Italy has endorsed numerous conventions and international agreements designed to safeguard biodiversity. Especially worthy of note, give its strategic importance on a global scale, is the Convention on Biological

Italy has endorsed numerous conventions and international agreements geared towards safeguarding biodiversity.

\_

<sup>&</sup>lt;sup>20</sup> Source: ISTAT

<sup>&</sup>lt;sup>21</sup>Stirbt der ländliche Raum? Zur Demographie ländlicher gebiete in Europa: Zahlen, Fakten, Schlussfolgerungen, Heilig, 2002; Demography of Europe - the extinction of the countryside?, Heilig, 2002

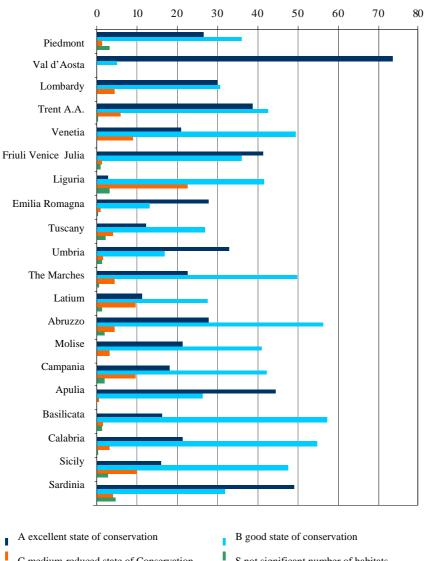
Diversity<sup>22</sup> signed in Rio de Janeiro on 5 June 1992 during the United Nations World Summit on the Environment and Development<sup>23</sup>. The CBD sets three specific objectives: 1) the preservation *in situ* and *ex situ* of biological diversity; 2) the sustainable use of the components of biological diversity; 3) an equitable distribution of the benefits produced by the use of genetic resources.

On the European level, the EU has issued two key directives for the preservation of biodiversity: the Bird Directive (79/409/EEC) on the protection of wild birds and the Habitat Directive (92/43/EEC) on the preservation of the natural and semi-natural habitats of wild flora and fauna. The specific objectives of the Habitat Directive include the creation of a cohesive European ecological network entitled Nature 2000 and consisting of Special Areas of Conservation (SACs) and Special Protection Areas (SPAs), with these last being determined in accordance with the provisions of the Bird Directive. The Bird Directive was transposed into national legislation with Law 157 of 11 February 1992, while the list of Italy's SPAs was published as part of a Ministerial Decree issued on 25 March 2005. The Habitat Directive was fully transposed into Italian law under Presidential Decree no. 120 of 12 March 2003. Later the lists of the Sites of Community Importance (SCIs) were published for the Alpine Bio-geographic region (Ministerial Decree of 25 March 2004), for the Continental region (Ministerial Decree of 25 March 2005) and for the Mediterranean region (Ministerial Decree of 5 July 2007). At present, the Nature Network 2000 consists of 589 SPAs, with a surface area of 4,379,777 hectares, equal to 14.5% of the national territory, and of 2,283 SCIs, with a surface area of 4,507,325 hectares, equal to 15% of the national territory (*Databank of* the Nature 2000, Ministry of the Environment, Land and Sea, 2007). All the habitats indicated in the Directive and exclusive to Italy - meaning that the country bears a particular responsibility for their wellbeing - are placed in at least one SCI and cover 72.4% of the total surface area of Italy's SCIs. The state of preservation, in terms of structure, functional performance and possibility for restoration, of all the habitats indicated in the directive and placed inside the SCIs, is rated as good to excellent in approximately 65% of the cases (Figure 3.8).

In Italy, the Nature 2000 currently consists of 589 SPAs, with a surface area of 4,379,777 hectares, equal to 14.5% of the national territory, plus 2,283 SCIs, with a surface area of 4,507,325 hectares, equal to 15% of the national territory.

<sup>&</sup>lt;sup>22</sup> Convention on Biological Diversity - CBD

<sup>&</sup>lt;sup>23</sup> United Nations Conference on Environment and Development - UNCED



At present Italy contains 2,283 Sites of community Importance (SCIs), with a surface area equal to 15% of the national territory. The state of conservation, in terms of the structure, functional performance and possibility for reclamation, of all the habitats indicated in the Directive and found inside the SCIs is rated good or excellent in 65% of the cases.

S not significant number of habitats C medium-reduced state of Conservation

Figure 3.8: Percentage of the surface area of the habitats found in SCIs, with respect to their total surface area, based on the state of conservation (updated to 31 August 2007)<sup>24</sup>

Another fundamental reference for the conservation of biodiversity in Italy is Framework Law no. 394 of 6 December 1991 on protected areas, an act that "lays down the underlying principles for the establishment and management of natural protected areas, in order to guarantee and promote, in a coordinated manner, the preservation and optimal use of the country's natural heritage". Accompanying the law are a series of measures meant to protect fauna and flora, regulate hunting, establish natural marine reserves, protect marine species and regulate fishing, in addition to safeguarding forest resources. Taken as a whole, the legislation approved has made it possible to carry out a number of different initiatives that attempt to safeguard and improve the conditions of our natural heritage. First of all, mention should be made

In Italy the protected areas established cover almost 3 million hectares of terrestrial areas (9.7% of the national territory), plus a slightly smaller surface area of marine zones, equal to 30% of national coastal waters.

<sup>&</sup>lt;sup>24</sup> Source: APAT analysis of data from the Ministry of the Environment, Land and Sea

of the 772 protected areas established, equal to almost 3 million hectares of terrestrial areas (9.7% of the national territory), plus a slightly smaller surface area in terms of marine zones, equal to 30% of the national coastal areas<sup>25</sup>.

Furthermore, thanks to Italy's endorsement of the Ramsar (Iran) Convention of 1971 on wetlands of international importance, 50 sites of major ecological importance, covering a total surface area of approximately 58,500 hectares, are protected.

Figure 3.9 shows the regional distribution of the protected areas, as per the provisions of the legislative instruments illustrated earlier.

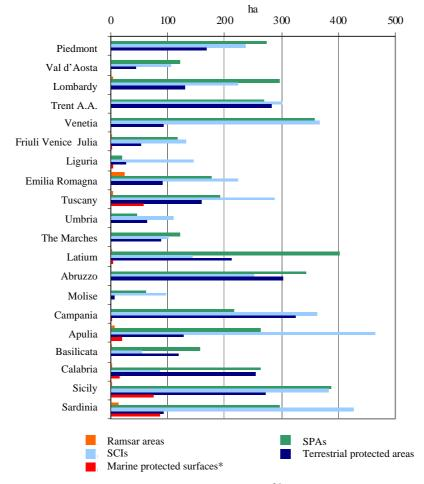


Figure 3.9: Regional distribution of protected areas<sup>26</sup>
\* Marine Mammals Sanctuary not included

As mentioned earlier, other regulatory measures safeguard biodiversity by laying down rules for certain humans activities. Hunting in our country, for example, is governed by Law no. 157 of 11 February 1992, which sets rules for the protection of wild homeotherm fauna and the levels of hunting within the national territory, as well as by the laws for each region. The national legislation provides the framework within

The natural heritage is currently protected as follows: 14.5% of the surface area of Italian territory holds SPAs. 15% holds SCIs (all approved by the European Commission) and 9.7% contains protected terrestrial areas, plus a slightly smaller surface area consisting of marine zones, equal to 30% of the national coastal waters. In addition, 50 Ramsar sites are protected. The regional distribution of surface areas protected in different modes shows that the regions with the largest areas covered by conservation efforts are Venetia, Latium, Abruzzo, Campania, Apulia, Sicily and Sardinia. *The legislation* establishes the principle that wild fauna are a resource of the State: safeguarding of this public

-

<sup>&</sup>lt;sup>25</sup> V EUAP, Ministry of the Environment, Land and Sea, 2003

which the regions must draft their legislation. The measures stipulate that wild fauna are resources belonging to the State: the defence of this public resource represents the norm, with hunting constituting an exception. The law also lays down a prohibition against the catching of birds while requiring that aspiring hunters take examinations and establishing that hunting licenses are valid throughout the national territory, in addition to setting the conditions for obtaining the license, together with the sanctions under the Criminal Code etc..

resource constitutes the rule, with hunting representing the exception.

As regards fishing, it should be noted that the reform of the CFP, referred to earlier, introduced a series of modifications meant to adjust the Policy, in the interests of protecting fish stocks and preserving the marine environment. The priority objectives include the sustainable use of fish resources through the implementation of strategies calling for, among other things, biological rest periods, the use of selective systems and the reduction of the level of fishing activities. The main changes in the CFP include a long-term approach that sets objectives for the achievement and/or maintenance of fishing stocks, together with a new policy for reducing the size of fishing fleets, uniform operating principles for systems of control and close involvement of the interested parties in the process of European-Community policy. Another step taken in support of the policy of involving the interested parties has been the formulation by the Ministry of Agricultural, Food and Forestry Policies of the Operational Program for Fishing FEP 2007/2013 (10 October 2007), with the organisation of a public consultation to obtain comments regarding the evaluation of the incidence of the Program. The objective of reducing the level of fishing operations is reached both by reducing the size of the fishing fleet and by placing limits on catches (Total Admissible Catch - TAC).

The priority objectives of Community Policy include the sustainable use of fishing resources, through strategies that include periods of biological rest, the use of selective systems and the reduction of the level of fishing operations.

Many other initiatives, some of them taken on the regional or local levels, focus on the study and monitoring of species and their habitats, as well as efforts of environmental restoration and restocking, plus the creation of ecological networks, the introduction of criteria of sustainability in the various production sectors, product certification and environmental education. Many of these efforts are directly or indirectly controlled by the numerous programs carried out on the local or national levels by public or private bodies, as well as by universities and other organisations. Monitoring plays an important role in the preservation of biodiversity, and it is approached as monitoring not only of the components of biodiversity, but also of the categories of activities that can prove detrimental to biodiversity. The Chart of Nature, the monitoring networks of the Environmental Agencies system and the reporting activities involving environmental data, such as the APAT Environmental Data Yearbook, are direct offshoots, or are closely tied

Many other initiatives, including some undertaken on the regional and local levels, are focussed on the monitoring of the species and habitats, on environmental reclamation and restocking, on the creation of ecological networks, on the implementation of criteria of sustainability in the

<sup>&</sup>lt;sup>26</sup> Sources: for the protected terrestrial and marine areas: the Ministry of the Environment, Land and Sea: see the Official List of Natural Protected Areas for 2003; for the Ramsar Sites: the Ministry of the Environment, Land and Sea, 2007; for the SCIs and the SPAs: APAT analysis of data from the Ministry of the Environment, Land and Sea (updated to 31 August 2007)

to, the objectives found under art. 7 of the CBD. Efforts of preservation in situ include not only the establishment of protected areas, as illustrated above, but also the identification of areas for the implementation of special measures of conservation. Falling under this objective are the measures of protection contemplated for areas adjoining the protected areas, as well as the various initiatives noteworthy examples of which can be observed within the national territory - for the establishment of ecological networks, both terrestrial and marine. The Italian Network of Germoplasm Banks for the ex situ preservation of wild flora (RIBES) is another major initiative for the preservation of germoplasm, as well as an incentive for studies on the subject (art. 9 of the CBD). As for the objective of the long-term use of biological components (art. 10 of the CBD), it includes initiatives designed to encourage the habitual use of biological resources, in accordance with traditional cultural practices that prove compatible, with one option for their implementation being the involvement of the local populations in the planning of actions for the restoration of biodiversity, together with improved cooperation between government authorities and the private sector. Major steps in this direction are the enactment of the 21 Agendas, plus efforts focussed on participation and access to information, as well as environmental certification and seals of quality for local products, with various examples of the application of such efforts on the local level found throughout the national territory. The Environmental Impact Assessment (EIA), Strategic Environmental Assessment (SEA) and the assessments of the incidence of plans and projects, as well as surveys meant to gauge environmental damage, are all actions contemplated under art. 14 of the CBD and designed to assess, and therefore minimise, impacts that can prove harmful to biodiversity. Last but not least are the activities of research and training in the environmental sector (art. 12 of the CBD), as well as those of instruction and dissemination to the public (art. 13 of the CBD). In the case of these last programs, the Ministry of the Environment, Land and Sea, together with the Ministry of Education, has carried out the program of the INFEA initiative on information, training and environmental education of 1995, a noteworthy effort of coordination meant to channel experiences and isolated initiatives on a local level in such a way that they can contribute to national programs and structures.

various production sectors, on the certification of products and on environmental education.

Finally, mention should also be made of initiatives involving the certification of forest activities and forest products. Forest certification is defined as a voluntary instrument issued by independent parties for the purpose of reconciling the requirements of sustainable forest management with the demands of the market. Internationally, two alternative systems of forest certification, both used in other European countries as well, can be identified: the PEFC (*Programme for Endorsement of Forest Certification Schemes*, 1999, promoted by owners of forests and the forest industry) and the FSC (*Forest Stewardship Council*, 1990, drawn up by environmentalist organisations and operative for a longer period of time). With the first forest certification having been awarded to the Magnificent Community of

At present, roughly 7% of the national forest surface area (equal to 675,845 hectares) is certified.

Fiemme (Province of Trent) in 1997, at present approximately 7% of the national forest area (equal to 675,845 hectares) has obtained this recognition. The majority of the forests certified are private property (approximately 54%), though the certification of public forests is also on the rise (46%). In addition to the Alpine regions, which hold the majority of Italy's certified forest areas, numerous zones in the central and southern Apennines have also been certified. A further development of note was the first certification of an Italian cork forest (FSC), in Tempio Pausania (Province of Sassari), in 2005.

In terms of application of the measures described above, a number of different public bodies, on both the central government and the local government levels, carry out activities of oversight. Considering only the specific field of nature conservation, mention can be made of the activities of the State Forestry Corps (which carried out more than 66,000 controls in 2004, resulting in over 2,300 legal measures regarding violations and/or administrative sanctions, a clear-cut increase over the 863 such measures of 2003) and the Environmental Defence Division of the Carabinieri Corps (which performed more than 2,000 controls in 2004, resulting in over 1,200 legal measures regarding violations and/or administrative sanctions, a clear-cut increase over the 18 such measures of 2003).

In the field of nature conservation, the State Forestry Corps and the Environmental Defence Division of the Carabinieri Corps play an important role in terms of controls.

The various actions outlined up to this point to safeguard nature and biodiversity can be effectively applied only if they are supported with adequate funding. In this respect, an examination of the data available for the period 2001-2004<sup>27</sup> shows that, on the average, roughly 21.9% of overall spending by the various ministries on the protection of the environment has been allocated for the defence of biodiversity and the countryside. The decrease of 4.3% registered during the period in question in the sum total of the available resources has not resulted in a reduction in the funds allocated to the sector, which, on the contrary, have registered an overall increase of 42%. In terms of the amounts paid out, the protection of biodiversity and the countryside again proved to be one of the most important sectors during the four-year period under examination, accounting for 57% of the total amounts spent.

During the period 2001-2004, an average of roughly 21.9% of the total spending by the various ministries on environmental protection was allocated to the protection of biodiversity and the landscape.

As for relations between agriculture and the environment, it should be noted that, while policies of rural development in the past, on both the national and extra-national levels, were primarily geared towards increasing the productivity of forestry and farming operations, for a number of decades now their priority objective has been efficiency and sustainability. Starting in the nineties, a thoroughgoing change in Community Agricultural Policy (CAP) has occurred, oriented towards supporting farmers in their efforts to take preventive action against risks of environmental deterioration and to play a positive role in the defence of the countryside. Specifically, the reform of the CAP over

The reform of
Community
Agricultural Policy
is meant to replace
traditional methods
of production with
an agricultural
system based on the
sustainable use of
resources and
protection of the
environment.

137

-

<sup>&</sup>lt;sup>27</sup> Spending on environmental protection by the administrative organs of the national government. *Years* 2001-2004. ISTAT

the middle term (2003) has established a system for the awarding of European-Community subsidies and bonuses that is no longer based on the types of crops grown and the quantities produced, but rather on the exercise of agricultural activities and on the awarding of a "single payment for each enterprise", on the condition that a number of obligatory operating criteria are met in the areas of environmental defence, food security and the wellbeing of animals. The EU also implements measures involving farming and food to support agricultural practices specifically geared towards defending the agricultural environment, biodiversity and the countryside. These modifications, referred as the "greening" of the CAP, are meant to supersede traditional methods of farming, in order to arrive at a production system based on the sustainable use of resources and protection of the environment.

In terms of maintaining or increasing the dimensions of the UAA nationwide, it should be noted that no specific objectives are set under either international or national legislation, though the last two European Action Programs in the field of the environment, as well as the 21 Agenda, set a number of general objectives, such as the sustainable use of the territory, the protection of Nature and biodiversity and the maintenance of the levels of production. These objectives are reiterated in the resulting thematic strategies, in the associated legislative proposals and in the numerous existing legislative measures. Community policies for agriculture and the environment call for incentives promoting production systems featuring low environmental impact, such as integrated and biological agriculture, as well as increased extensive production, safeguarding of habitats of elevated naturalistic value, maintenance of biodiversity and the low-intensity management of pasturelands. Equally important are the national guidelines, geared towards promoting a generational turnover, together with economic and social development of agriculture, in addition to providing incentives for the reconstitution of farmlands and farming enterprises.

Within this framework of measures and facilitations, particular attention is focussed on biological agriculture. This is a method of agricultural production, animal husbandry and industrial processing transformation of foodstuffs whose purpose is to promote methods for the production of raw materials and foods that respect natural cycles, safeguard biodiversity, contribute to the wellbeing of animals and defend the countryside, the fertility of the soil and non-renewable resources. In Italy the surface areas involved in or being converted to biological agriculture in 2006 were equal to 1,148,162 hectares (+2,42%) compared to 2005), representing 9% of the national UAA. Italy leads the EU in terms of both the number of biological farming enterprises and the surface area involved (17% of the biological UAA of EU-25), followed by Germany and Spain (Figure 3.10).

European-Community policies on agriculture and the environment call for incentives promoting production activities of low environmental impact. National guidelines promote generational turnover, economic and social development and the reconstitution of farmlands and farming enterprises.

In Italy the surface areas involved in, or being converted to, biological agriculture in 2006 were equal to 1,148,162 hectares (+2.42% compared to 2005), representing 9% of the national UAA.

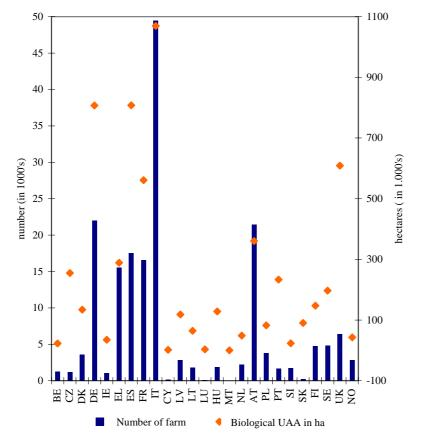


Figure 3.10: Number and UAA of farming enterprises run under the biological method in Europe  $\left(2005\right)^{28}$ 

European-Community policies, on farming and the environment contemplated incentives for production activities of low environmental impact; the national guidelines promote generational turnover, economic and social development and the reconstitution of farmland and farming enterprises. Italy leads Europe in terms of the number of biological farming enterprises and the surface area involved (17% of the biological UAA in the EU-25), followed by Germany and Spain.

\_

<sup>&</sup>lt;sup>28</sup> Source: SINAB