

"Capacity Building and Strengthening Institutional Arrangement"

Workshop: "Environmental Impact Assessment (EIA) (for Assessors)"

Main technical activities of Strategic Environmental Assessment (SEA) process and Italian experiences in SEA

Mr. Gianluca Leone, Mr. Stefano Pranzo

APAT

Agency for Environmental Protection and Technical Services



SEA in italy

The SEA directive transposition in italian legislation

In Italy the SEA Directive has been transposed in 152/2006 legislative decree, but, since it is actually subjected to review, SEA is not still in force at national level.

Some Italian regions implemented the SEA and what follows here based on international and regional experiences and reference documents.



Strategic Environmental Assessment (SEA)

SEA: an important tool for a sustainable planning

- Strategic Environmental assessment is supposed to support a better consideration/integration of environmental aspects in strategic decision making by gathering and analysing information within a systematic and participative process
- The inclusion of a wider set of factors (environmental, economics, social and technical factors) in decision-making should contribute to more effective and sustainable solutions
- The wide participative principle aims at enabling greater transparency and integration.
- The SEA carrying out will require more structured planning and consultation procedures



The Principles of SEA

SEA: an important tool for a sustainable planning

- SEA should be applied, at the earliest stage, to all plans or programmes that may have environmental consequences.
- The initiator of a proposed plan or program should be responsible for the preparation of an SEA report
- The SEA report should be reviewed by environmental authorities and other interested parties and by the public.
- The competent authority should take the SEA report into account in making decisions about the proposed plan.
- Consultation and participation are integral to the SEA process.



Integration into planning and decision-making

The Strategic Environmental Assessment must be carried out during the preparation of the plan and programme.

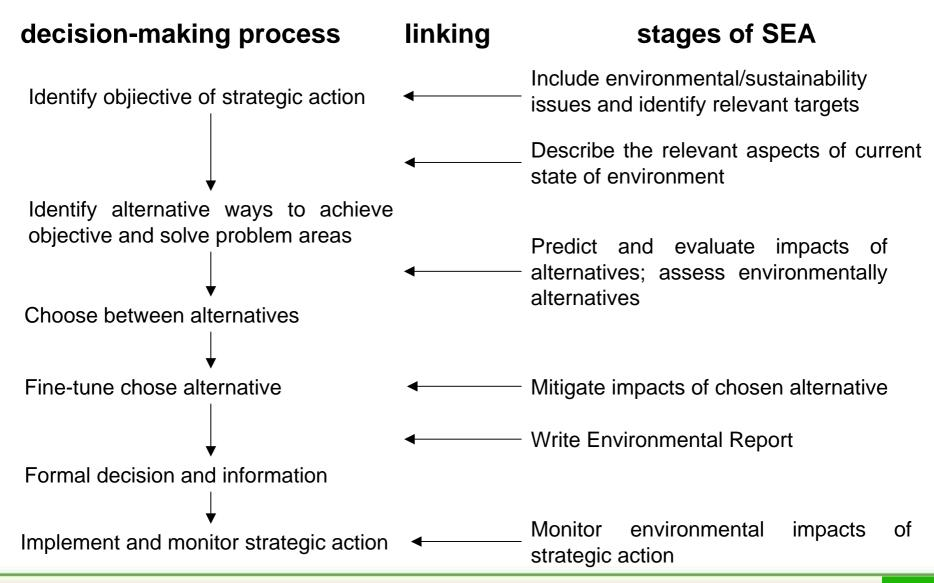
The environmental assessment procedure, therefore, should:

- be integrated into existing procedures for the adoption of plans or programmes.
- influence the way the plans and programmes themselves are drawn up. While a plan or programme is relatively fluid (at the earliest stage), it may be easier to discard elements which are likely to have undesirable environmental effects than it would be when the plan or programme has been completed. At that stage, an environmental assessment may be informative but is likely to be less influential.

The SEA is, therefore, a constructive, assessment, management and monitoring tool rather than an external tool of control



Integration into planning and decision-making





The stages of SEA Process

The structure of SEA process:

The structure of the SEA process should depend on the planning procedure to which the SEA is linked. The following steps should be followed:

- Screening (to determine whether an SEA is necessary);
- Startup of the SEA process
- Scoping (to determine the issues to be included in the SEA);
- environmental detail analysis
- predicting impacts and assessment of the alternatives
- Implementation and monitoring;
- Consultation, participation and information of environmental authorities and public.



To determine whether an SEA is necessary

Plans should be screened to determine the need for SEA as early as possible.

The European Directive deems certain plans and programmes (defined in article 3, paragraph 2) to have likely significants effects on the environment.

In addition to these, the SEA should be carried out to plans or programmes (included minor modifications and small areas) which:

- set the framework for future development consent of projects and;
- are likely to have significant environmental effects.

Criteria (the so-called 'significance criteria') for determining the likely significant effects are:

- criteria relating to the characteristics of the plan or programme
- criteria relating to the characteristics of the effects and area likely to be affected



Plans and programmes to have likely significants effects on the environment pursuant European directive 42/2001/EC (article 3, paragraph 2)

Plans which set the framework for future development consent of projects listed in Annexes I and II to Directive 85/337/EEC (projects to be subjected to EIA)

&

Plans which are prepared for agriculture, forestry, fisheries, energy, industry, transport, waste management, water management, telecommunications, tourism, town and country planning or land use

Plans which, in view of the likely effect on sites, have been determined to require an assessment pursuant to Article 6 or 7 of Directive 92/43/EEC (any likely plan to have a significant effect on certain sites, areas designated under international/national legislation on conservation of natural habitats and of wild fauna and flora)



Criteria relating to the characteristics of the plans or programmes

- the degree to which the plan or programme sets a framework for projects and other activities, either with regard to the location, nature, size and operating conditions or by allocating resources;
- the degree to which the plan or programme influences other plans and programmes including those in a hierarchy;
- the relevance of the plan or programme for the integration of environmental considerations in particular with a view to promoting sustainable development;
- environmental problems relevant to the plan or programme;
- the relevance of the plan or program for the implementation of international legislation on the environment (e.g. plans and programmes linked to wastemanagement or water protection).



Criteria relating to the characteristics of the effects and area likely to be affected

- the probability, duration, frequency and reversibility of the effects;
- the cumulative nature of the effects,
- the transboundary nature of the effects;
- the risks to human health or the environment (e.g. due to accidents);
- the magnitude and spatial extent of the effects (geographical area and size of the population likely to be affected),
- the value and vulnerability of the area likely to be affected due to:
 - special natural characteristics or cultural heritage;
 - exceeded environmental quality standards or limit values;
 - intensive land-use;
- the effects on areas or landscapes which have a recognised national or international protection status.



to determine whether an SEA is necessary

Applying the criteria for determining likely environmental effects requires a comprehensive and systematic approach:

for identifying likely significant effects the 'receptors' of these effects should be considered i.e. biodiversity, population, human health, fauna, flora, soil, water, air, climatic factors, material assets, cultural heritage including architectural and archaeological heritage, landscape and the interrelationship between these factors

It should also be taken into account

whether the effects are secondary, cumulative, synergistic, short, medium and long-term permanent and temporary, positive and negative



Startup of the SEA process

Following screening, the SEA process should be carefully planned by:

- setting clear targets for the SEA report;
- setting up an interdisciplinary team;
- ensuring good collaboration exists between the planning and environmental authorities;
- laying down a SEA process timing;
- enabling effective feedback to be made;
- providing sufficient time and resources to carry out public participation
- establishing modalities for participation
- ensuring that the results of the evaluation are taken into consideration in the final decision;



To Determine the issues to be included in the SEA

Scoping should help to ensure that the issues dealt with in the SEA process are confined to those relevant to plan or programme. Scoping should involve the following steps:

- an outline of the contents, reference normative, main objectives of the plan or programme and relationship with other plans and programmes;
- definition of geographical and time scope of the plan or programme;
- an overview of the characteristics of territory likely to be affected;
- assumption of environmental objectives, established at international and national level, which are relevant to the PP and the way those have been taking into account (testing of plan sustainability);
- identification of environmental aspects which are relevant to PP (environmental baseline).



Assumption of Environmental objectives which are relevant to the PP

Environmental objectives should be based on :

• Sustainable and environmental protection policies on international, national and local level. International objectives are often incorporated in objectives on national, regional and local levels and these could often be sufficient for this purpose.

European reference documents are: the Sixth Environmental Action Programme and The EU Sustainable Development Strategy.

• opportunity to link them to targets measurable by indicators.

Testing the sustainability of plan

Plan objectives should be compare against sustainability objectives in order to ensure the environmental compatibility of plan

Possible conflicts should be analyzed to change wording of plan objectives.



Example sustainability objectives and indicators

Headline objective	headline indicator	detailed indicator
To improve air quality	Days when pollution is higher	Number of days per year of air pollution; annual average pollutants concentration
To improve water quality	Rivers of good or fair quality	Dangerous substance in water, Nutrients in water
To mantain and enhance biodiversity, flora and fauna	Population of wild birds	Native species at risk especially protected species
To conserve the historic environment	Buildings of grade I and II at risk of decay	Loss or damage to listed buildings and their settings
To reduce contributions to climate change	Emissions of greenhouse gases	CO2 emission by sector (tonn per years)
To avoid, reduce and manage flood risk	Properties at risk of flooding	Numbers of people and properties affected by flood events, frequency of flood events



Example of matrix for environmental and plan objectives comparison

	ı			
Plan objectives (PO)	Environmental objectives (EO)			
	Objective A	Objective B	Objective C	
Objective 1	positive compatible	positive compatible	neutral	
Objective 2	neutral	possible conflict	positive compatible	
Objective 3	positive compatible	positive compatible	possible conflict	

PO: satisfy housing need by the development of some greenfield

EO: protect greenfield land

Recommendation: change wording of PO to prioritize brownfield development over greenfield, but not to rule out greenfield development completely

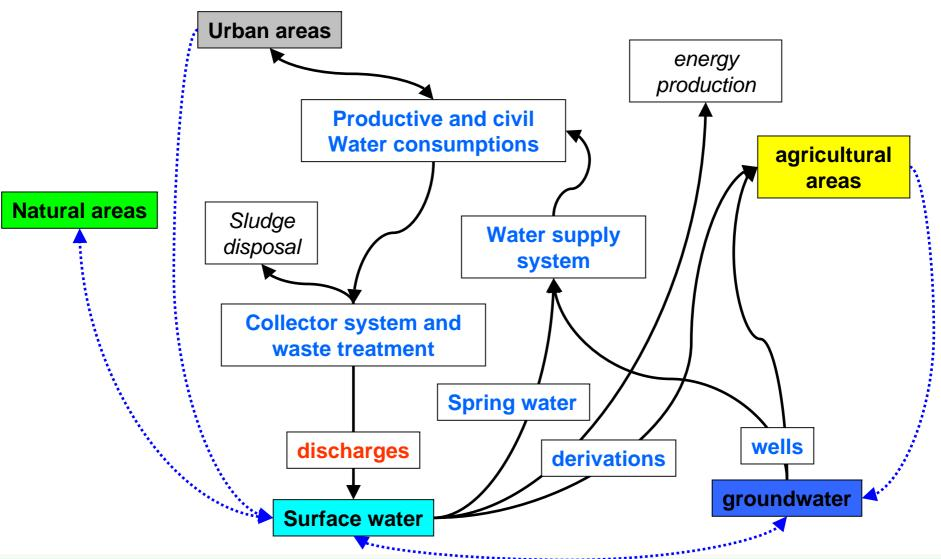


Identification of environmental aspects/impacts which are relevant to PP

This step should follow a systemic approach rayher than being a selection of singles environmental components in order to highligth the relationship between anthropic pressures and environmental sensitivities.



Scoping Water plan: Systemic considered for predicting of effects





Information to be provided is the following:

- the environmental characteristics of area likely to be significantly affected
- the relevant aspects of the current state of environment
- Areas of particular environmental importance, areas designated under intenational/national legislation
- any existing environmental problems which are relevant to PP
- Development of reference forecasting scenarios



the relevant aspects of the current state of environment

The information on the relevant aspects of the current state of the environment is necessary for the understanding of how the plan or programme could significantly affect the environment in the area in question.



The environmental characteristics of area likely to be significantly affected

Examples of characteristics could be:

- an area specially sensitive or vulnerable to acidification,
- an area of high botanical value
- an area densely populated (many people will be affected by traffic noise)

It should be noted that such areas could be found outside the area covered by the plan or programme.

Any existing environmental problems which are relevant to PP

The purpose of this information is to provide for an assessment of how these problems will affect the plan or programme or whether it is likely to aggravate, reduce or in any other way affect existing environmental problems.



Development of reference forecasting scenarios

- Reference forecasting scenarios regards the likely evolution of the relevant aspects without the implementation of the plan or programme
- They are therefore an important frame of reference for the comparative assessment of the effects of implementing the plan and its alternatives.
- The description of the evolution should cover roughly the same time horizon as that envisaged for the implementation of the plan or programme.
- Effects of other adopted plans or programmes, or decisions made that would affect the area in question, should also be considered.
- The development of scenarios consist of selection and forecasting of evolution of the main social, economical, territorial and environmental variables
- i.e. demographic, industrial, energetic scenario, scenario for agriculture,, scenario for biodiversity, transport demand, supply-need water resources...



predicting and appraising environmental impacts

- identification of environmental impacts (impacts pathways, causal matrix, check list)
- prediction of environmental impacts (modelling, GIS)
- evaluation of environmental impacts (targets/indicators)
- The choice of impact forecasting method should depend on the selected environmental indicators and on the type and level of detail of the action proposed and alternatives to be compared

Comparative Assessment of alternatives

Identification of criteria/indicator and choice of techniques for appraising the alternatives

assessment of the alternatives by using integrated indicators, multicriteria analysis, cost-benefits analysis



predicting and appraising environmental impacts

The purpose of impacts prediction is to appraisal the effectiveness of singles action lines which constitute the proposed plan and alternatives.

Indicators use is necessary for the prediction of environmental impacts/effects

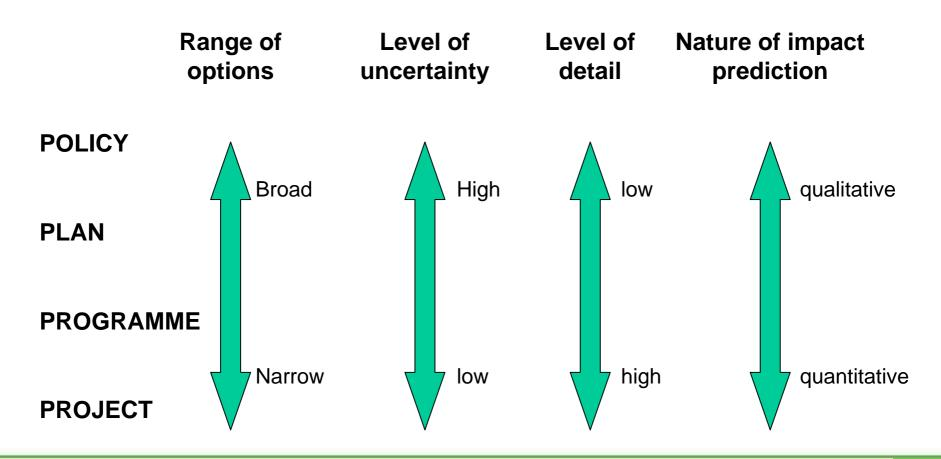
Indicators should be selected to reflect objectives/targets and to distinguish between the different types of alternatives that are to be considered.

The impacts predictions can be qualitative or detailed and quantitative.

For the higher (strategic level) planning level informations may be less quantitative and more general than at the lower (executive level) planning level



predicting and appraising environmental impacts





Comparative assessment of alternatives

The impacts of the proposed plan should be compared with those of alternatives including the do-nothing alternative.

Alternatives may be evaluated using:

- multi-criteria analysis, aggregating the separate indicators by making use of the assumed preferences of decision-makers;
- monetary valuation of some of the impacts, expressing these in general economic cost-benefit analysis terms
- integrated indicators



water plan: simple example of comparison of alternatives

Reference scenario: growth water demand (20% in 5 years)

Action line 1: 10% increase of supply by desalination plant

Action line 2: 10% increase of supply by derivation project

Action line 1: 20% decrease of demand by implementing

Alternativa B Action line 1: 20% decrease of demand by implementing of recycling and saving measures of waste and rain water in buildings and urban areas

Action line 2: 5% decrease of loss by improvement in distribution system

According to environmental criterion alternative B is better because it doesn't generate energetics impacts (use from desalination plant) and land occupation (plants)



Multi criteria decision analysis (MCDA)

The common purpose of MCDA methods is to evaluate and choose among alternatives based on multiple criteria using systematic analysis.

MCDA techniques can be used to identify a single most preferred option, to rank option or simply to distinguish acceptable from unacceptable possibilities.

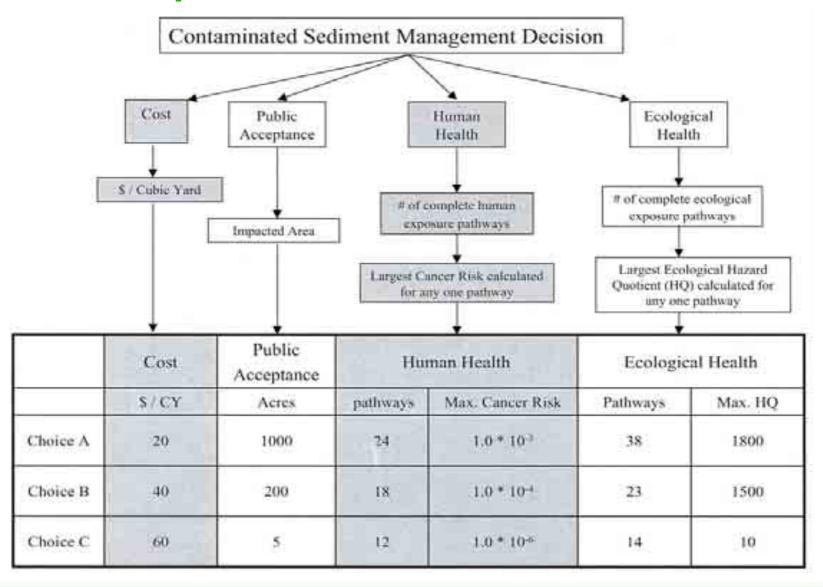
Multi Attribute Utility Theory (MAUT) and Analytical hierarchy process (AHP)

Through the use of utility/value functions, the **MAUT** method transforms the diverse criteria into 1 common dimensionless scale (typically 0–1) of utility or value. The criteria can be combined with weighting functions of the criteria within the overall decision to form a decision score for each alternative.

AHP uses a numerical scale and moves systematically through all pairwise comparisons of criteria and alternatives rather than using utility functions. AHP is appropriate for qualitative analysis because it makes relative judgments rather than absolute judgments.

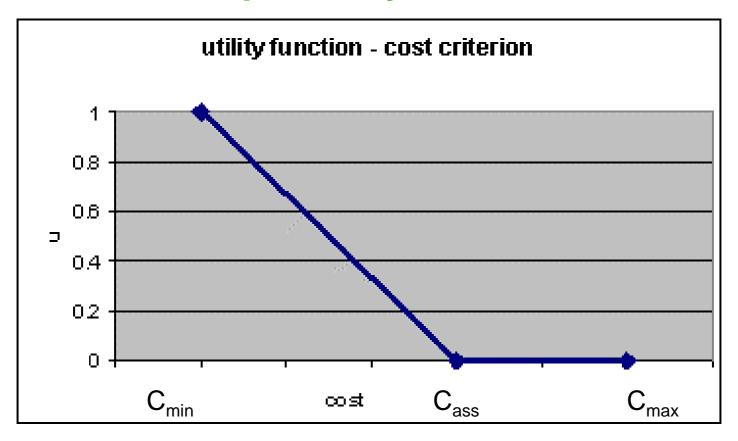


Example decision criteria and matrix





Example utility function



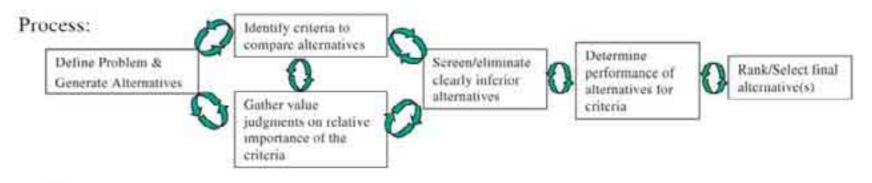
 C_{ass} (assegnated cost): the utility function returns null value over C_{ass} C_{min} and C_{ass} are established by experts

Egyptian and Italian Cooperation Programme on Environment Environmental Impact Assessment (EIA) (for Assessors)

Synthesis of multicriteria decision analysis

People:

	Scientists and Engineers	
Stakeholders (Public, Business, Interest groups)		



Tools:

Environmental Assessment/Modeling (Risk/Ecological/Environmental Assessment and Simulation Models)

Decision Analysis (Group Decision Making Techniques/Decision Methodologies and Software)



Decision support tools

Geographical Information System

The use of overlay mapping in GIS enable to elaborate jointly environmental, territorial, landscaping, socio-political information.

This method supports the analysis of the interrelationship between the main pressure of forecast actions with the sensibilities of affected environmental receptors.

The analysis of these interrelationships between work and environment supports the development of indicators for the appraising and the setting up multi-scenarios to be compared with the current state of environment.

Integrated end point indicators

They enable to combine the effects from different sources of pollution on an area of protection with the same measure unit example:

area of protection	Source of impacts	integrated indicator
Human health	traffic accident, air pollution, noise	DALY (Disability Adjusted Life Years)



Prediction and assessment techniques

	Assessment stages		
Support decision techniques	Identify effects	Predict effects	assessment
expert judgment	X	X	X
public participation	X		X
geographical information system		X	X
modelling		X	
scenario/sensitivity analysis		X	
multi-criteria analysis			X
Integrated indicators			X
ecological footprints			X



The environmental Report

Environmental Report is the part of the plan or programme documentation containing all the information relate to:

- identification, description and evaluation of the likely significant effects on the environment of implementing the plan or programme;
- reasonable alternatives taking into account the objectives and the geographical scope of the plan or programme.

It also forms the main basis for monitoring the significant effects of the implementation of the plan or programme.

The environmental report is, therefore, the central part of the environmental assessment.

The responsible for preparing the environmental report in many cases could be the authority or natural or legal person responsible for preparing the plan or programme.



The environmental Report

Environmental Report contents

The Environmental Report should include:

- main objectives of the plan, contents and relationship with other relevant
 PP
- environmental protection objectives relevant to PP and the way those objectives have been taken into account
- current state of environment, existing environmental problem for areas likely to be significantly affected;
- the likely significant impacts/effects on the environment of implementing the plan or programme
- environmental protection measures envisaged to prevent and reduce any adverse effects
- analysis of alternatives, outline of the reasons for selecting the alternatives, description of how the assessment was undertaken including any difficulties encountered
- measures and monitoring plan
- non-technical summary of the information



Implementation and monitoring

to ensure that there is a mechanism for correcting unacceptable aspects of implementation

An environmental action and monitoring plan should be proposed in the Environmental Report to ensure sufficient control of environmental impacts, including the ability to take remedial measures.

The Purposes are:

- testing the effectiveness of plan actions in the course of time (degree of objectives achievement),
- testing state of plan implementation,
- identifying at an early stage unforeseen adverse effects



Implementation and monitoring

to ensure that there is a mechanism for correcting unacceptable aspects of implementation

Monitoring plan should include:

- objectives and effects to be monitored
- existing monitoring arrangements
- effective and efficiency indicators and their linking with objectives;
- existing data sources and informative databases to set indicators
- •how data will be collect, elaborate and represent
- competent authority for various monitoring activities
- monitoring activities timing
- tools for carrying out monitoring (calculation, sampling and measurement)
- defining appropriate corrective actions to reduce unforeseen adverse effects.



The SEA Process

Consultation and participation

Consultation and opinions of certain authorities and members of the public during the preparation of plan contribute to more transparency in the decision-making and to the quality and comprehensiveness of information to decision-makers.

A effective participation process create the bases for public acceptance of projects/measures identified by plan.

The management of a participation process should involve the following key steps:

- identifying the authorities to be consulted;
- defining how they will partecipate to preparation of plan or programme
- establish the participation time in the course of preparation of plan or programme



Consultation and participation

Which authorities to be consulted?

"authorities" to be consulted should be included in following categories:

- regional governmental units likely affected by effects of implementing the plan or programme
- relevant environmental authorities
- environmental agencies, inspectorates and research institutions performing a public task at various administrative levels
- territorial management body whose covered areas are affected by plan (management of protected areas, basin authorithies)
- health agencies;
- competent sectoral authorities
- "public" meant as one or more natural or legal persons, their associations, organisations or groups.
- relevant non-governmental organisations such as promoting environmental protection and others organisations concerned



Consultation and participation

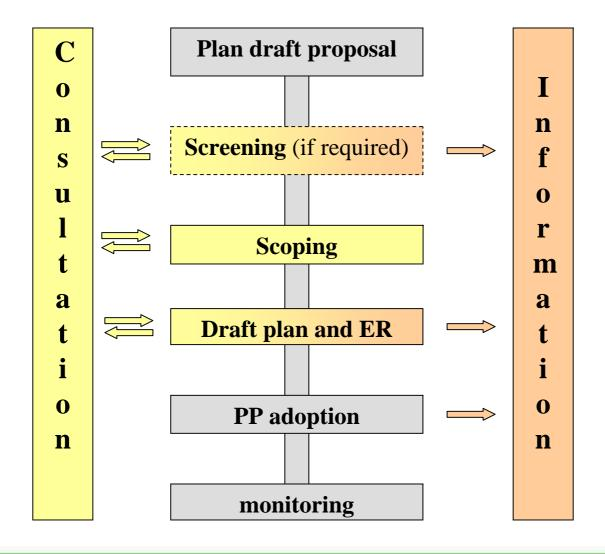
Forms of public consultation.

Possible methods and techniques for public consultation are:

- seeking written comments on draft proposals,
- Public hearings,
- steering groups,
- focus groups,
- advisory committees or interviews
- internet forum
- newsletter



Consultation and participation





The potential role of Environmental Agencies in SEA

- authoritiy to be consulted
- environmental data/indicators provider
- environmental monitoring
- environmental assessment and planning support;
- Environmental Report preparer