

CASE STUDY 1 (KNOWLEDGE): EIA OF A PORT PROJECT USING SCHEME OF THE PROGRAMMATIC AND PLANNING STAGES (USING THE FORMS AND DOCUMENTATION ON A REAL CASE-STUDY IN ITALY)

Ms. Marilena Flori

APAT

Agency for Environmental Protection and Technical Services



Contents

- 1. Tourist port carrying out
- 2. Site map
- 3. Works area: air photo
- 4. Works area: view from the top
- 5. Works area: view from the sea
- 6. Programmatic phase
- 7. Knowledge phase
- 8. Analytic phase (a)
- 9. Analytic phase (b) (Hydrogeologic risk map)
- 10. Analytic phase (c)
- 11. Assessment phase
- 12. Project compatibility check
- 13. Planning phase (a)
- 14. Planning phase (b)



Contents

- 15. Planning phase (c)
- 16. Planning phase (d)
- 17. Planning phase (e)
- 18. Planning phase (f)
- 19. Planning phase (g)



1. Tourist port carrying out

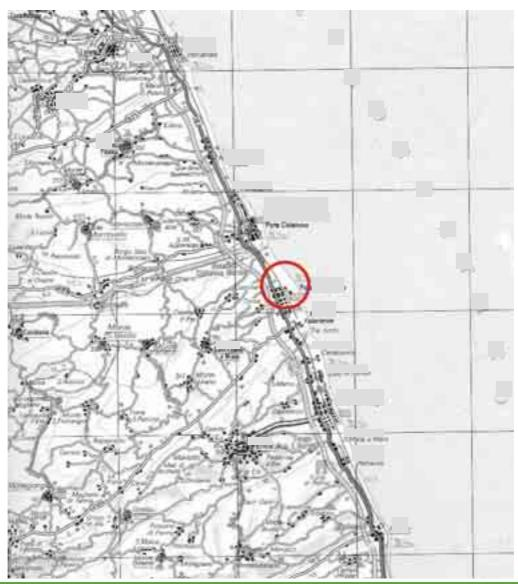
The port has sufficient capacity for 330 boat-places; a sea surface about 60.000 mq; a land surface about 68.000 mq

The study is furnished with:

- Programmatic phase report
- Planning phase report
- Environmental phase report
- Cartography
- •Tables, graphs, matrixes
- Photographic documents
- •Non technical synthesis report





2. Site map





3. Works area: air photo of







4. Works area: view from the top





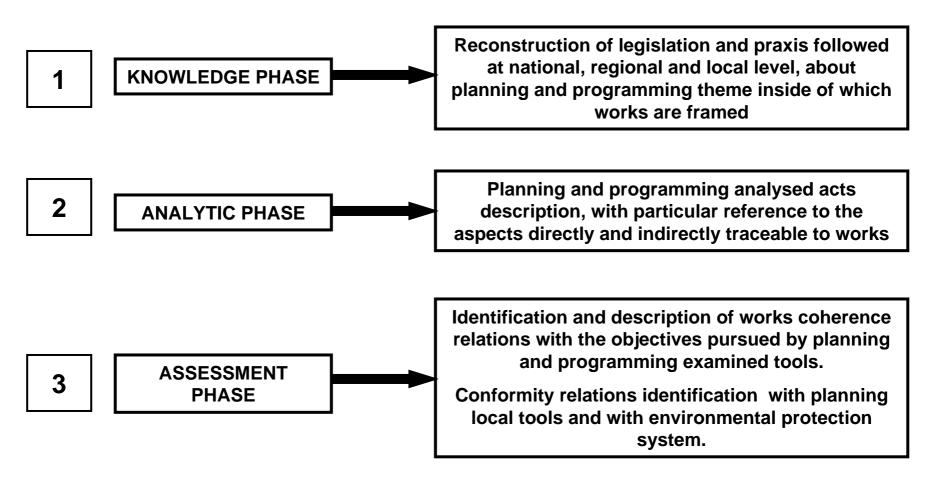
5. Works area: view from the sea





6. Programmatic phase

The programmatic phase is articulated in the following three parts:



Ms. Marilena Flori Mod.PS.BIB-FOR.01.07 Rev 0 del 18/06/07



7. Knowledge phase

- Transport General Plan, with regard to portual systems
- Navigation Code and activities regulation
- Sectional Programmatic Plans : pleasure boating; fishing, commercial portual activities
- Coastal Plan
- Transport regional and provincial plans
- Works sectional regional plans in the national planning area: pleasure boating; fishing, commercial portual activities
- Other programming and financing tools
- Regional and wide area plans for the environmental protection and reclamation, territorial and landscape plans, coastal and sea environment protection
- Local town planning tools and portual scheme



8. Analytic phase (a)

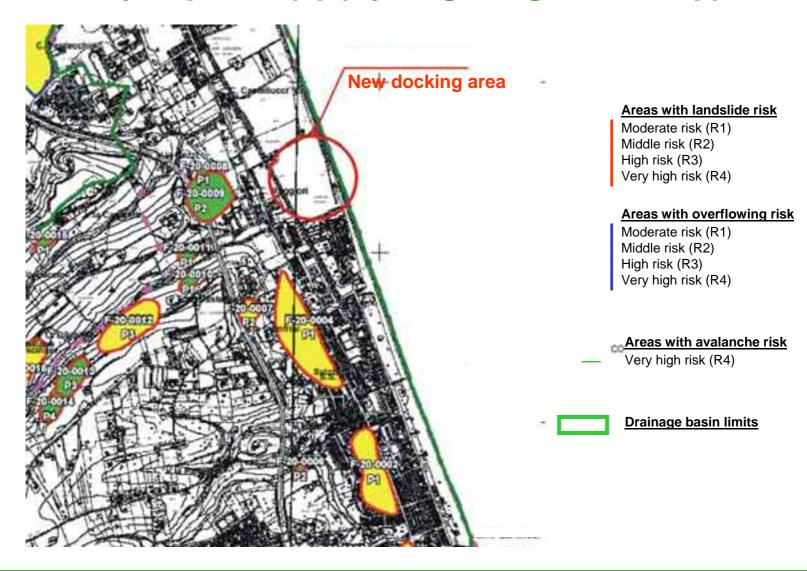
- Transport sector
- Hydrogeologic defence sector (hydrogeologic dangerousness areas; water protection plan; coastal areas integrated management plan)



Drainage basin n. 20



9. Analytic phase (b) (Hydrogeologic risk map)





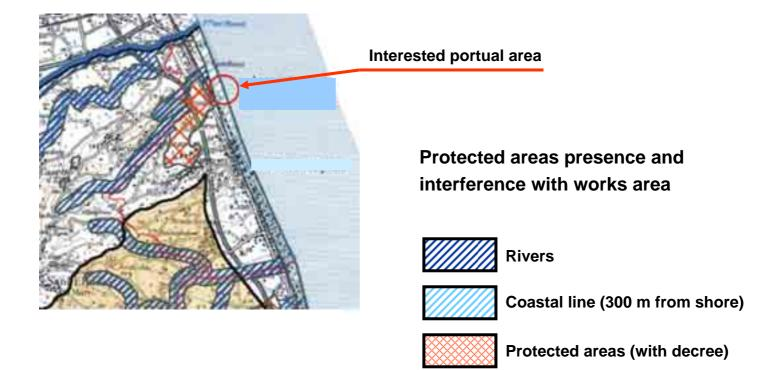
10. Analytic phase (c)

- Extractive activities sector and waste management sector (Extractive activities regional plan; Waste management regional plan; Extractive activities provincial plan; Waste management provincial plan)
- Economic and finalcial sector (Development regional programm; Territorial classification plan)
- Environmental regional landscape plan
- Provincial planning
- Local planning



11. Assessment phase

- Direct interference relation
- Planning compatibility check (with all the sectors and at all levels)



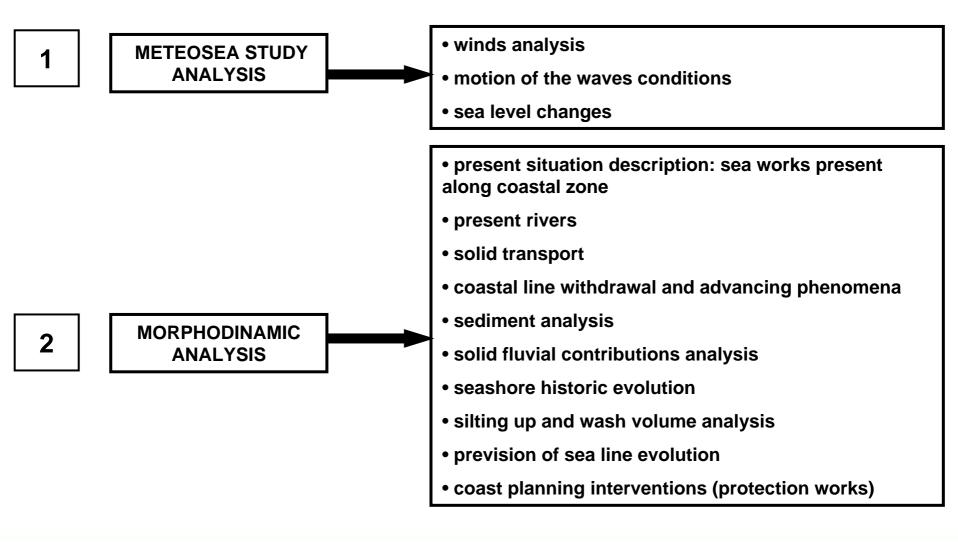


12. Project compatibility check

REGULATIONS	Transport sector	•
	Hydrogeologic defence sector	•
	Extractive activities and waste management sectors	•
	Economic and financial sector	•
PLANNING AND PROGRAMMING TOOLS	Regional level	•
	Provincial level	•
	Local level	•

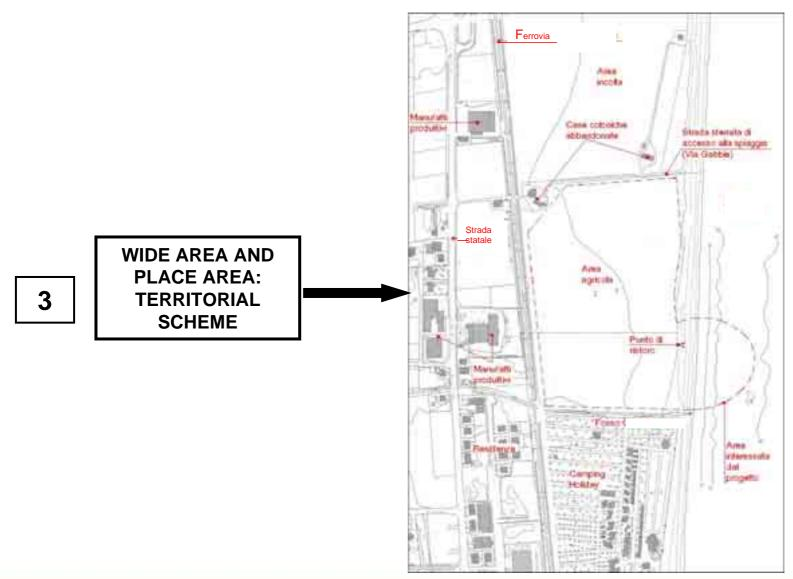


13. Planning phase (a)





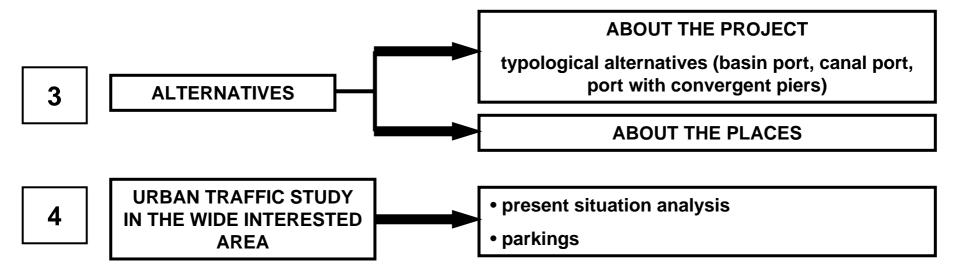
14. Planning phase (b)



Ms. Marilena Flori

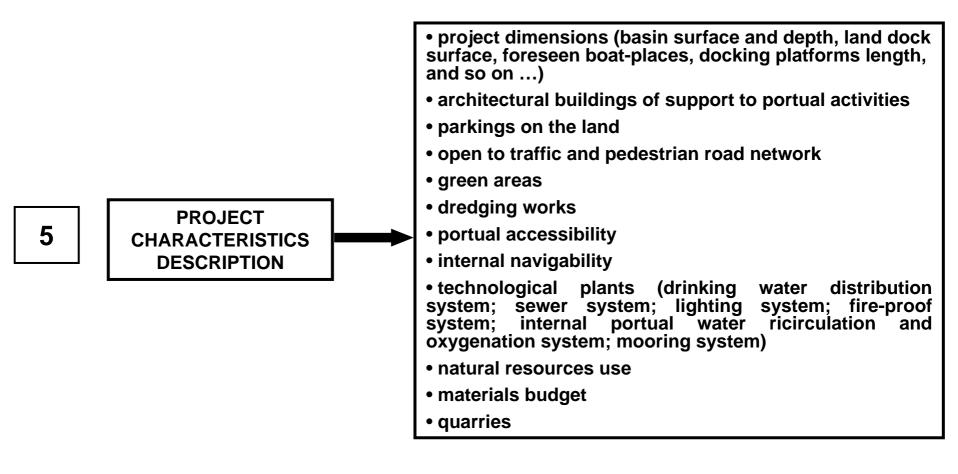


15. Planning phase (c)



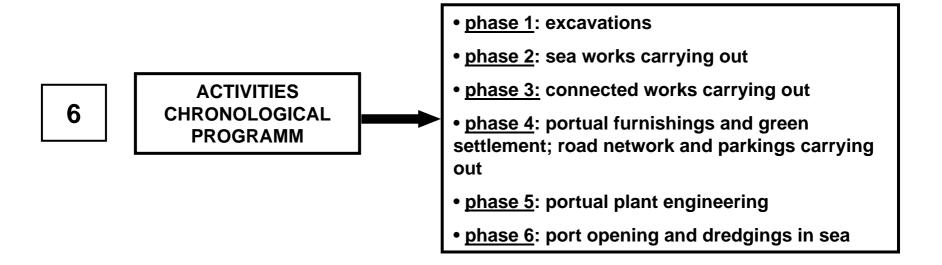


16. Planning phase (d)



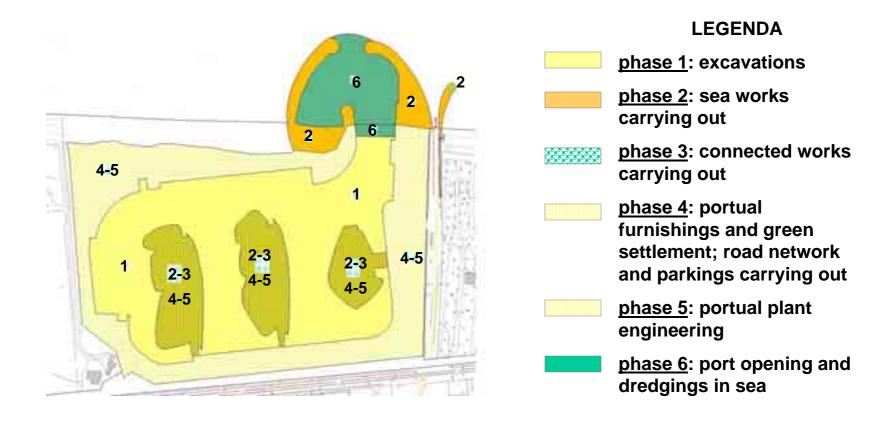


17. Planning phase (e)



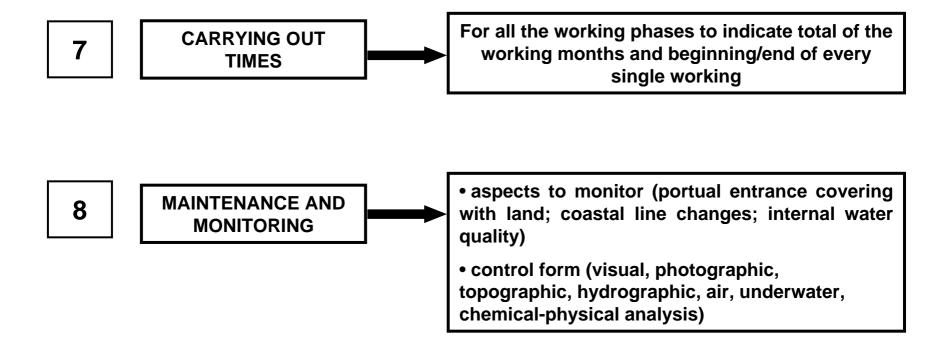


18. Planning phase (f)





19. Planning phase (g)



Ms. Marilena Flori