# Flood Risk Assessment in the Czech Republic

# Pavla Štěpánková, Karel Drbal

T.G. Masaryk Water Research Institute, Brno branch, Czech Republic





## **Flood Directive**

on the assessment and management of flood risks (2007/60/ES) demands:

**1.** 

#### **Preliminary Flood Risk Assessment**

- before end of the year 2011
- identify areas where the flood risk is significant

**2.** 

Flood Hazard Maps & Flood Risk Maps

- risk analysis for areas with significant flood risk

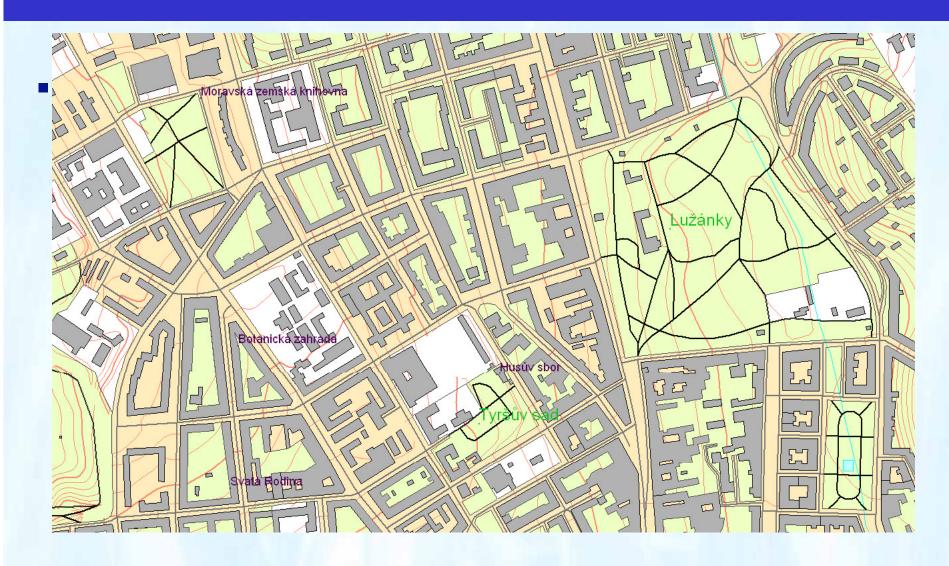
3.





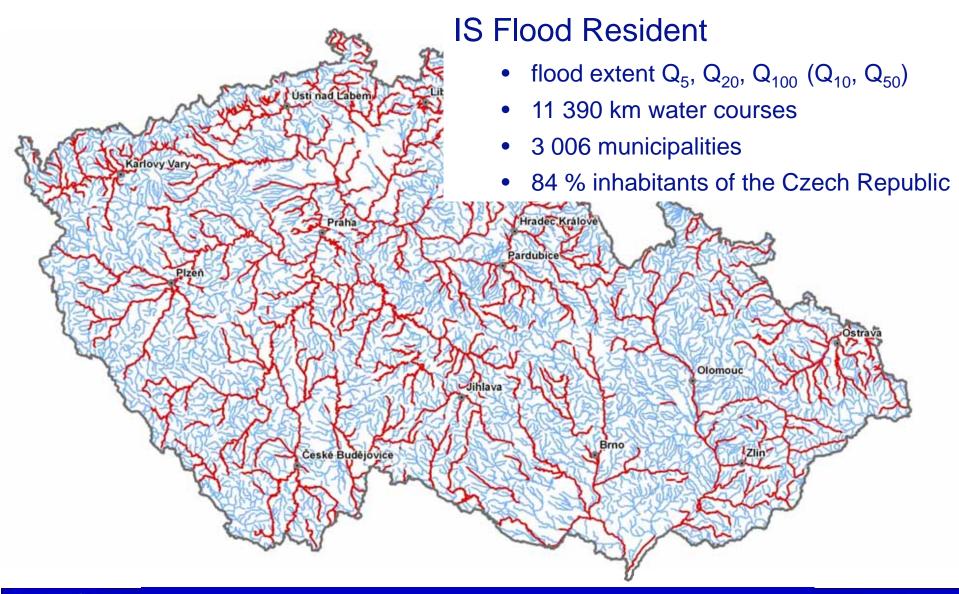


# **Preliminary Flood Risk Assessment**





## Water courses with determined flood extent for return period 100 years





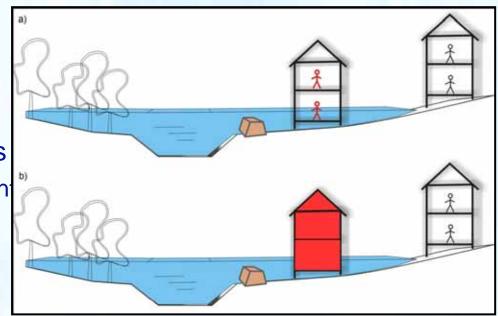
# Preliminary Flood Risk Assessment

## Main aspects

- number of permanent residents aggrieved by the flood extent in flood plains
- value of property aggrieved by the flood extent in flood plains
  - for various probabilities of occurrence (respectively return period min.
    5, 20, 100 years) of flood hazard (hazard scenarios)

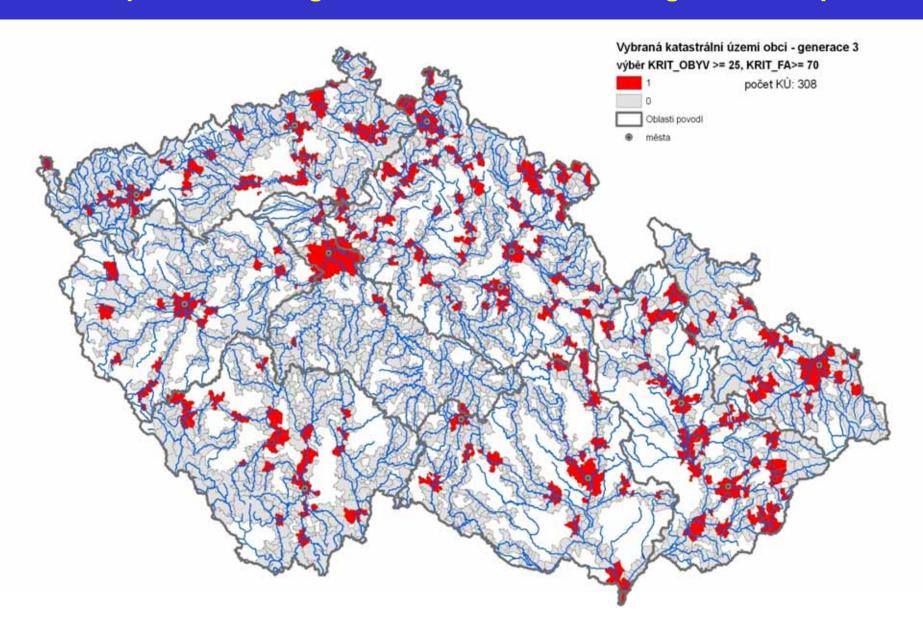
# Auxiliary aspects

- potential sources of pollution
- significant culture monuments
  - aggrieved by the flood extent



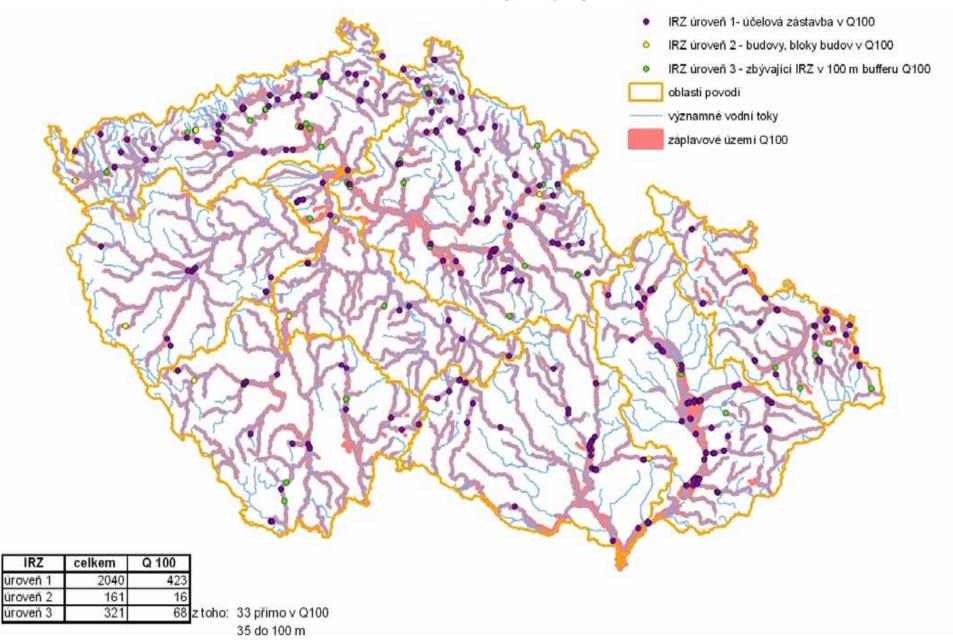


## Municipalities with significant flood risk according to main aspects

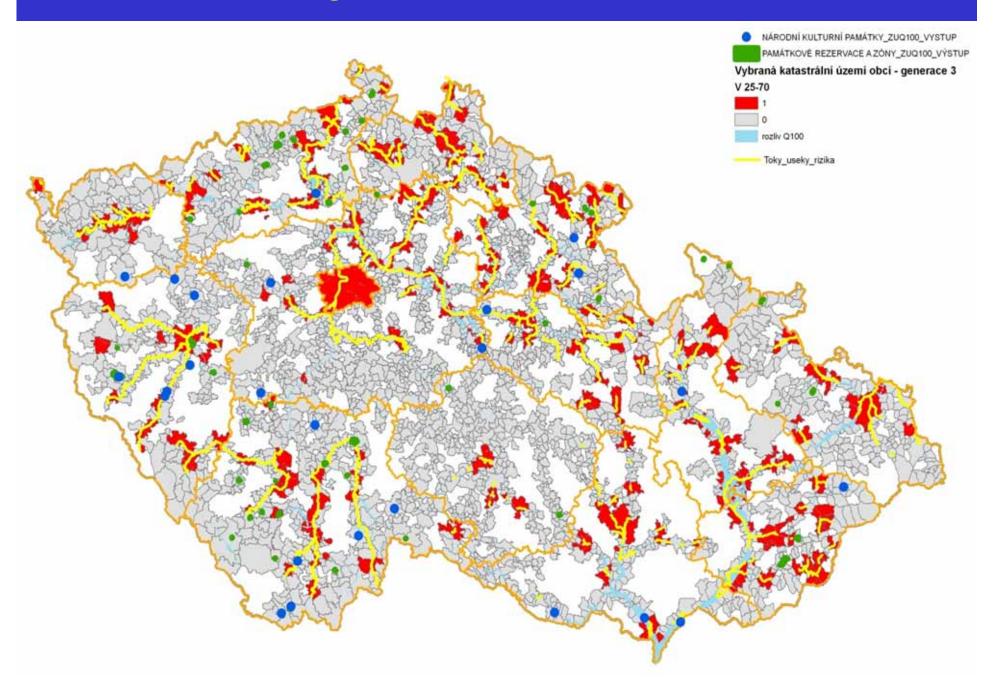


## **Potential sources of pollution**

#### Integrovaný registr znečišťování - 2004-2007



## **Significant culture monuments**



## Proposed river segments in areas of significant flood risk - 1st stage



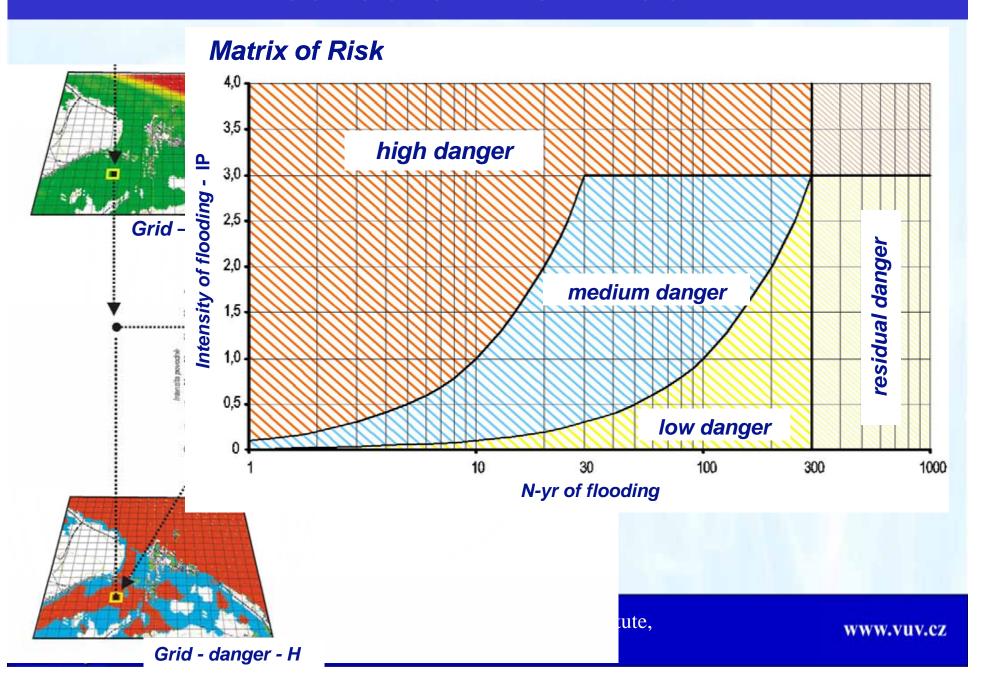


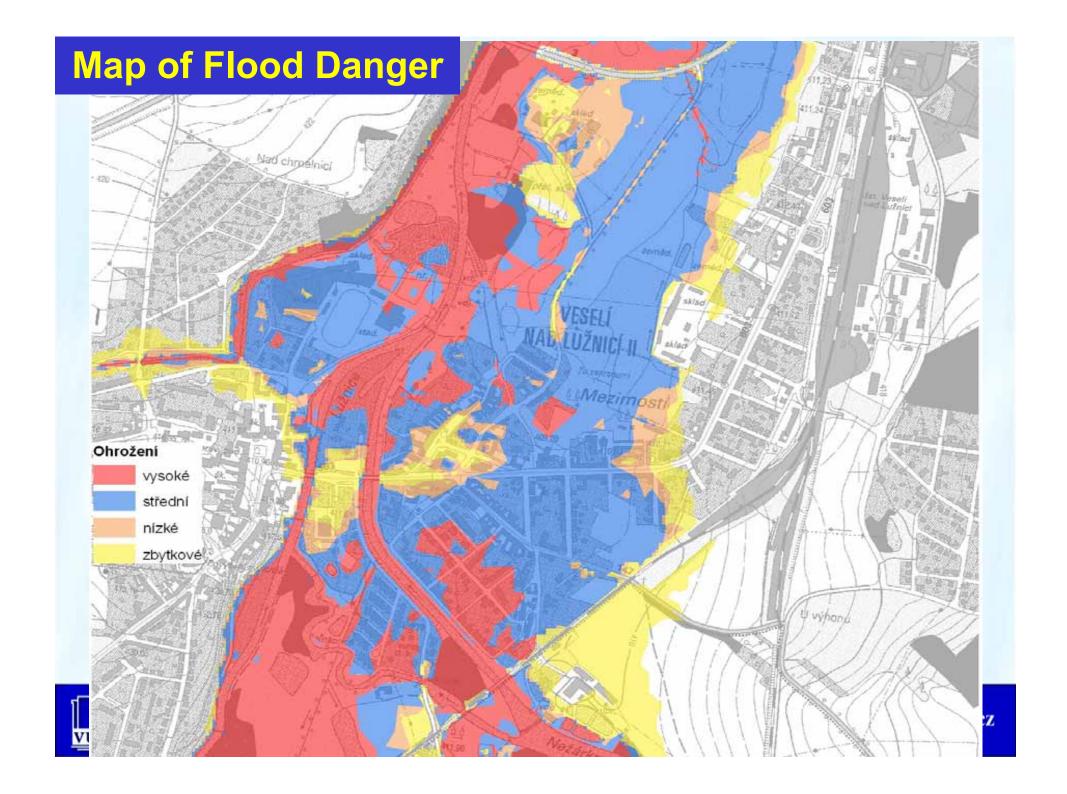
# Flood Risk Mapping

- for proposed river segments in areas of significant flood risk
- Maps of flood hazard Q5yr, Q20yr, Q100yr, Q500yr
  - map of flooding / inundation
  - map of depths
  - map of water flow velocity
    - ⇒ intensity of flood
- Map of Flood Danger
  - Method of Risk Matrix (Beffa, Switzerland)
    - no need for quantification of flood damages
- Map of Flood Risk
  - danger + vulnerability of objects



# **Method of Risk Matrix**





## Interpretation of Results

color scale – categories of flood threat in floodplain

#### Classification of Danger

Danger H	Category of Danger	Recommendation	
H > 0,1 or IP > 3	(4) High	Do neither allow new nor extend recent build-up areas, where can people or animal live. For recent build-up areas suggest such flood protection, which will reduce risk to acceptable level.	
0,01 < H < 0,1	(3) Medium	Development is possible with some restrictions resulted from detailed analysis of potential flood hazard. Build-up of sensitive objects (e.g. hospitals, schools, fire station etc.) is unsuitable there. It is not	

- review of present and future land use
- restriction of some activities in areas with higher level of flood danger
- use: process of land use planning, proposal of flood protection measures

P > 0,0033 (1) Residu	land use zoning focused on especially sensitive objects (health care institution, historical objects etc.)
-----------------------	--



# Map of Flood Risk

- combination of danger and vulnerability of objects in floodplain
- setting of land use classes
- assignment of maximal acceptable risk to every class



## **Classes of land use**


Living	Low
Civic amenities	Low
Transport and technical infrastructure	Low
Manufacture	Low
Agricultural manufacture	Low
Sport and collective recreation	Medium



# Map of Flood Risk

#### Result

areas beyond the limits of maximal acceptable (present, future)



- Next step detailed appraisal of these "areas in risk" from point of view of risk management (reduction of risk to acceptable level)
- basis for Flood Risk Management Plan



