



Coastal Protection in The Netherlands

Giorgio Santinelli

2 mei 2016

Coastal Protection

INTRODUCTION

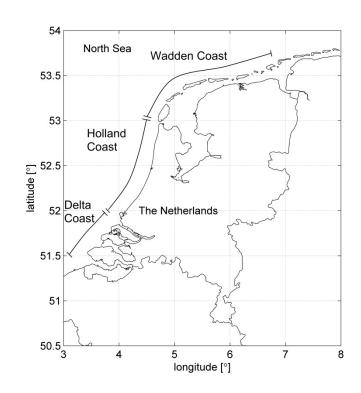
The Dutch coast

- 350km long.
- 27% of the territory is located below mean sea level.
- 55% is prone to flooding.

History of nourishments

- Storm of 1953.
- Law of 1990.
- Law of 2000.
- Dynamic Preservation

Nourishment practices: underwater + beach 12 millions m³ of sand





Coastal Protection

Safety, Nature or Sustainability?





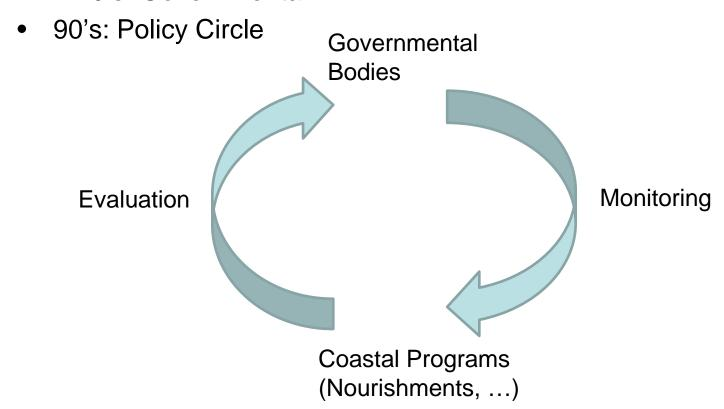







Coastal Protection

- Before 1970: Local Authorities decided upon Coastal Protection
- ~ 70's: Governmental





Coastal Policy: Monitoring program



Transects on a yearly-base Multi-beam monitoring

NOA

Data SIO, NOAA, U.S. Navy, NGA, GEBCO

Image © 2012 TerraMetrics

lmage © 2012 Aerodata International Surveys

Testing, Evalutaion, Application

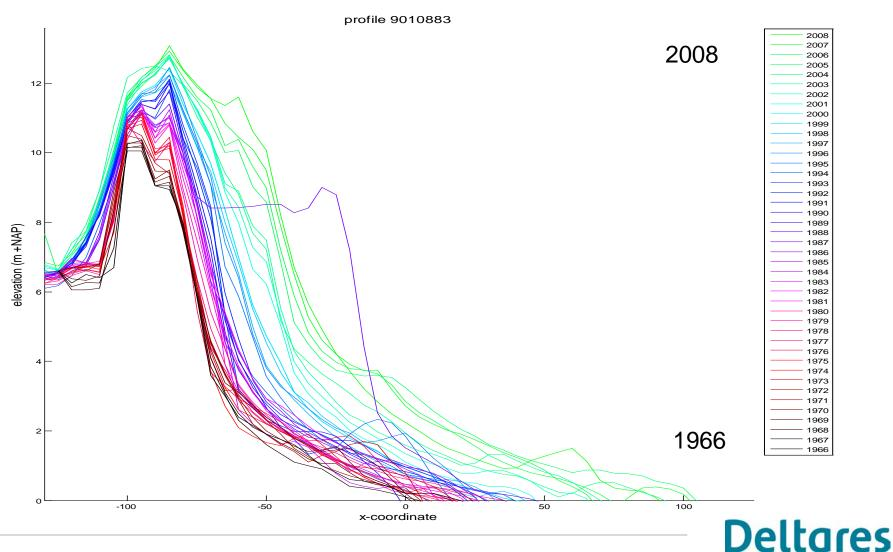


Google earth

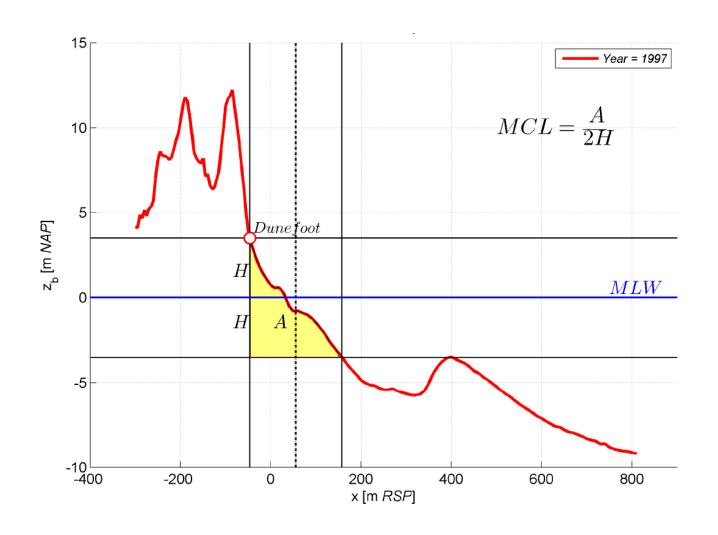
www.OpenEarth.eu

Coastal Policy: Jarkus monitoring program

Since the start of regular nourishments, more space is available on the coast



Evalutation: Momentary Coast Line





Coastal Indicators

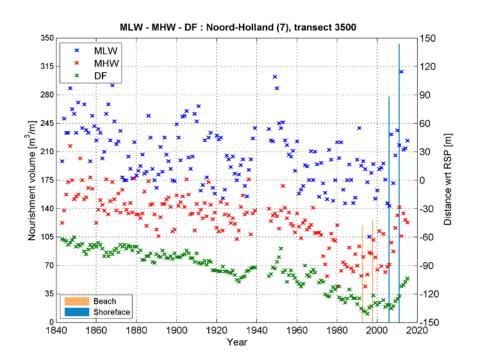
Help to assess the State of the Coast.

170 years of monitoring program for NH and ZH

Momentary Coast Line

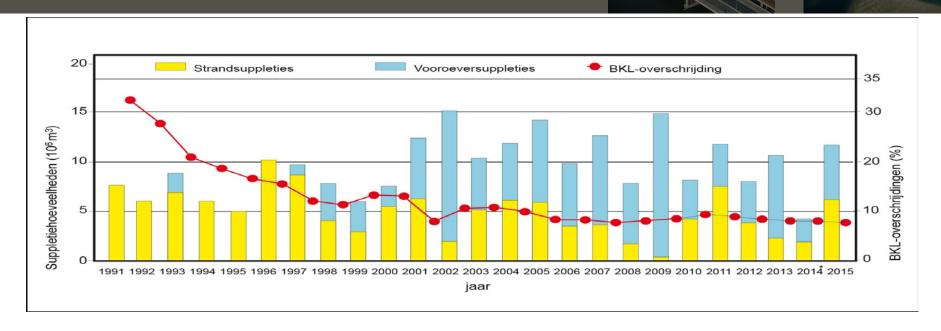
MKL - TKL - BKL : Rijnland (8), transect 8250 300 MKL TKL 288 BKL 276 _രo ×× Nourishment volume [m²/m] 220 225 180 135 264 240 228 216 204 192 Beach Shoreface ____180 2020 1960 1970 1980 1990 2000 2010 Year

Mean High/Low Water, Dune Foot





Coastal Policy



Methods: Pre-design,
Morphological and dynamic
coastal development in different
time and space scales, Model
Development, Scale Trials,
Implementation itself, Monitoring
and Evaluation, Reporting,
Modification procedures

Coastal nourishments and the yearly monitoring make part of the policy circle

Participants: Rijkswaterstaat, regionale en lokale overheden, onderzoeksinstituten, privé partijen



Coastal Programs

Nourishment Program 2012-2015

Evaluation

Nourishment Program 2016-2019

- •...
- Maaswerken
- Coastal Maintenance
- Zandmotor
- Room for the rivers
- Delta Programma
- Foreshore defense
- •...

http://www.rijkswaterstaat.nl/water



Coastal Policy: Zandmotor

