



SUMMER SCHOOL WORKSHOP

# ACTION 2020-2-21: COPERNICUS FOR CULTURAL HERITAGE





SPACE FOR CULTURAL HERITAGE An ESA EO perspective on Trends, Challenges and Future Prospects in Cultural Heritage

Dr. J. Patruno

RHEA Group c/o ESA ESRIN



PARCO REGIONALE DELL'APPIA ANTICA Ex Cartiera Latina - Via Appia Antica, 42

## Observing the Earth: Cultural Heritage from Space

#### UNDERSTAND

- Subsidence, ground motion detection
- Urban sprawl monitoring
- Climate Change indicators
- Sites monitoring and detection (buried sites)

#### SECURE

- Monitoring of the destruction or looting of sites
- Air pollution monitoring
- Coastline monitoring (erosion)




#### BENEFIT

- Risk assessment/Land use change maps
- Preventive investigation for infrastructures realization
- Dissemination of culture awareness



### EO use to date: which applications (1)

Identification of new archaeological sites and further exploration of existing ones



ESA and the Vatican Apostolic Library: preservation, management and exploitation of archived information



SUMMER SCHOOL WORKSHOP ACTION 2020-2-21: COPERNICUS FOR CULTURAL HERITAGE



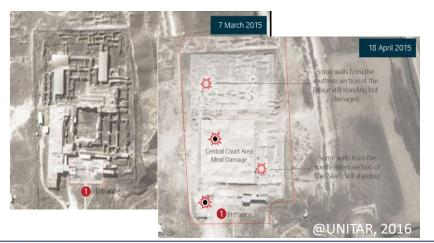


## EO use to date: which applications (2)

Intentional site destruction (religious and fundamental reasons)

Indirect site destruction (side-effect of a local human-made crisis)

Poaching of hidden archaeological artefacts / Looting



Urban sprawl and tourism impact

(High frequency of observations VHR imagery Near Real Time observation)







ANTHROPOGENIC IMP

0

## EO use to date: which applications (2)

Intentional site destruction (religious and fundamental reasons)

Indirect site destruction (side-effect of a local human-made crisis)

Poaching of hidden archaeological artefacts / Looting

7 March 2015

18 April 2015

Urban sprawl and tourism impact (High frequency of observations VHR imagery Near Real Time observation)









### Privilege preventive actions to reactive ones




## New applications and techniques

- Mostly site-based, limited
- Survey
- Looting

**APPLICATION** 

- Features detection
- Automation of process:
- detection/counting/prospection etc.
- Cultural Heritage Fruition



ARTIFICIAL INTELLIGENCE DEEP LEARNING/CNN COMPUTER VISION AR/VR CROWDSOURCING CITIZEN SCIENCE

> Datasets typically tailored to the research interests of individual projects and dataset heterogeneity

Data aggregation/inter-project comparison challenging even when data are publicly available

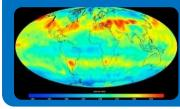


### ESA's Earth Observation Mission



### Sentinel Expansion Missions

CO2M - Anthropogenic CO, Monitoring




Causes of Climate Change

#### **CRISTAL – Polar Ice & Snow Topography**

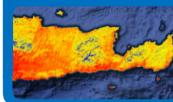


Effects of Climate Change

#### CIMR – Passive Microwave Radiometer




Sea: Surface Temp. & Ice Concentration LST – Land Surface Temperature Mission




Agriculture & Urban Management

CHIME – Hyperspectral Imaging Mission



Food Security, Soil, Minerals, Biodiversity

**ROSE-L – L-band SAR Mission** 



Vegetation & Ground Motion & Moisture









#### Contribution of EO services and products such as those from Copernicus and Contributing Missions in last years for Cultural Heritage







#### Contribution of EO services and products such as those from Copernicus and Contributing Missions in last years for Cultural Heritage

- Management of cultural heritage during emergencies (especially in the case of geo-hazards)

- Mapping, monitoring, preservation and management of cultural heritage become a daily routine







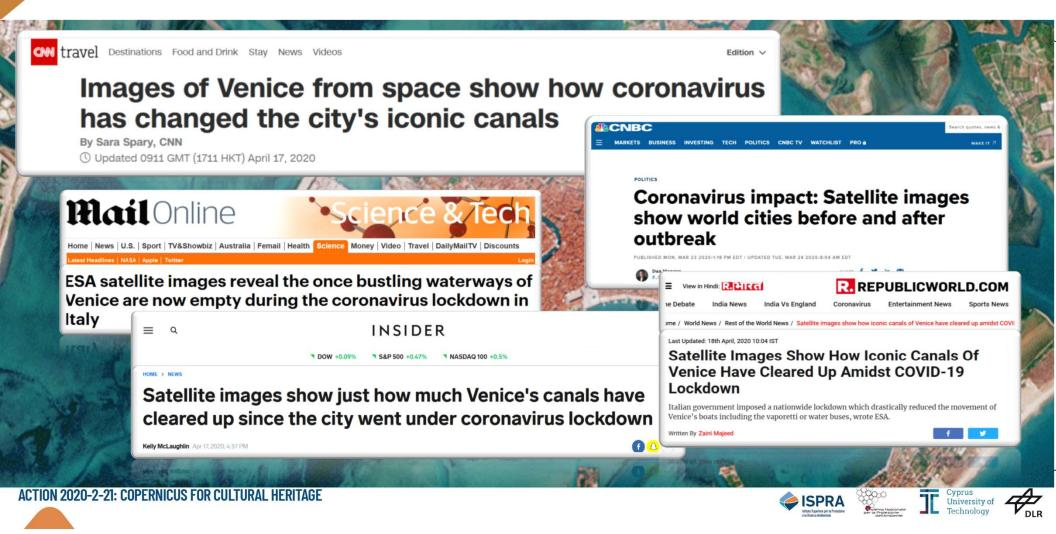
#### **AWARENESS**

Ad-hoc activities must be based on the usage of available Copernicus products in collaboration with the CH community in order to improve the knowledge about the Copernicus offering and potential.





### EO to raise awareness during the pandemic









## Pandemic and Cultural Heritage

According to UNESCO's World Heritage Committee, as of early April 2020:

- 71% of the 1,121 World Heritage sites had been closed
- 18% were only partially open

increased vulnerability to looting

suspension of rehabilitation, conservation and archaeological exploration works

decline in cultural funding

#### Need to rethink business models for Cultural Heritage in the future

SUMMER SCHOOL WORKSHOP Action 2020-2-21: Copernicus for Cultural Heritage



## A larger stakeholders base

To date

Mostly research and institutional

#### New actors in the domain


- archaeological parks management
- companies providing virtual tours
- environmental organizations
- governmental authorities
- prosecutors
- media
- citizens community







### DTE – Cultural Heritage as a new element







## Recommendation for a way forward

- Strengthen the communication and the synergies between EO experts and Cultural Heritage management
- Provide user-ready products (connection between the data providers and the end-users site managers)
  - Supporting the generation of processes and practices for technology and Cultural Heritage

#### MULTI-SOURCE DATA

- Predictive decision support capability for sustainable tourism policies and actions
- Engagement of multi- and inter-disciplinary communities to fill the gap between experts (remote sensing, CH managers, AI experts, social scientists, civil protection and actors from impact sectors)
- Involving the Public Administration in the planning of PROCEDURES AND BEHAVIOUR for prevention and of REGIONAL PLANNING ACTIONS according to specific risks (mitigation, prevention, conservation)





INNOVATION

## Partnering with ESA

ESA supports projects that want to leverage EO data in the cloud, with sponsorship initiatives that facilitate the access to European EO Platforms and Data

Innovative projects combining the power of future technologies to preserve and enhance the fruition of Cultural Heritage







Harbor of Trajan in the first Sentinel-1 acquisition over Rome. Patruno et al, 2016

# **THANK YOU!**

Dr. J. Patruno j.patruno@rheagroup.com

SUMMER SCHOOL WORKSHOP ACTION 2020-2-21: COPERNICUS FOR CULTURAL HERITAGE

## **13-16.06.2023**

PARCO REGIONALE DELL'APPIA ANTICA Ex Cartiera Latina - Via Appia Antica, 42



